

# **Predicted Views**

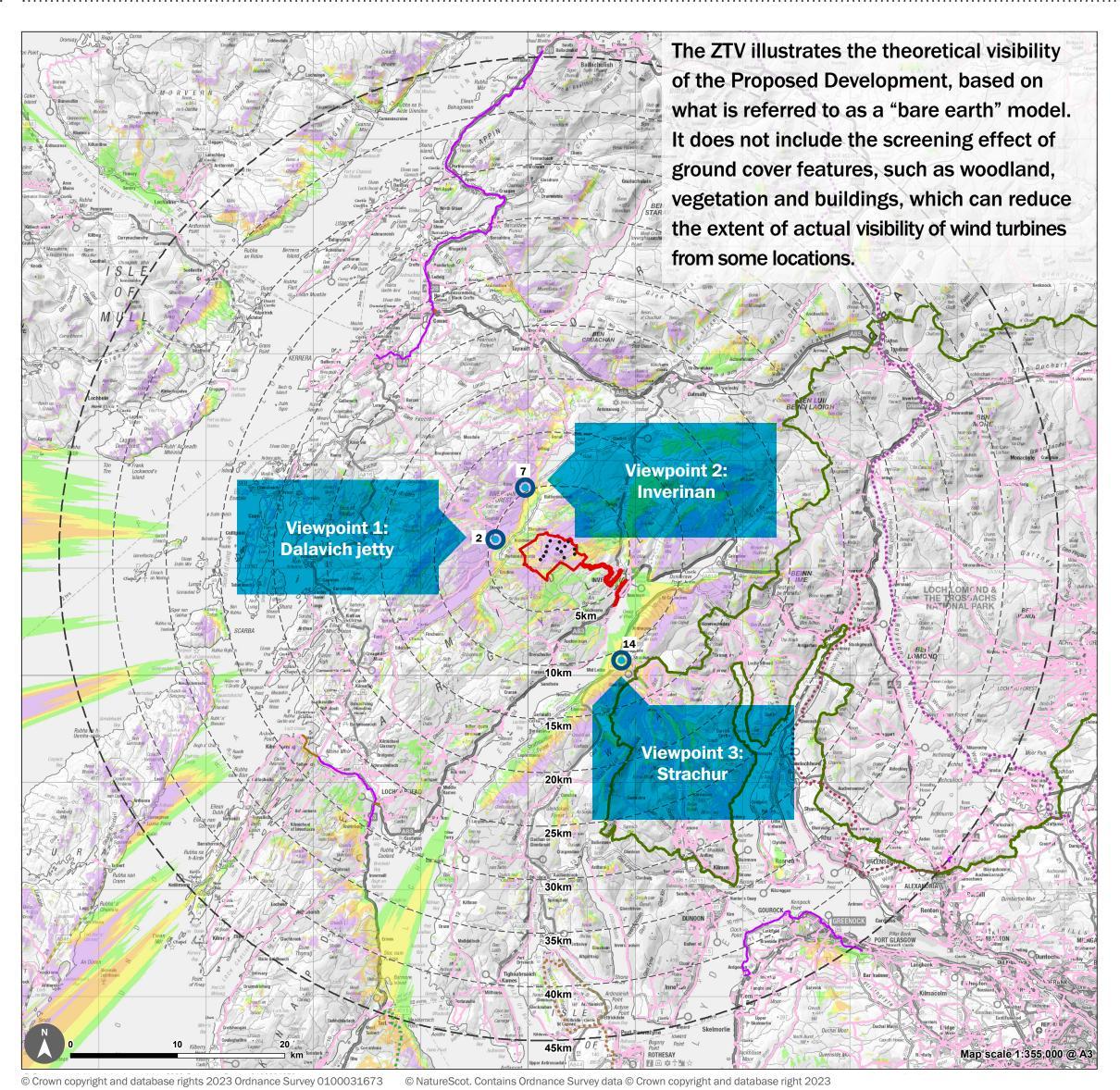
# **Zone of Theoretical Visibility (ZTV)**



We have submitted our application for An Carr Dubh Wind Farm and these three visualisations have been provided to demonstrate how the proposed wind farm could look at its maximum size of 13 turbines at 180m to blade tip. These three viewpoints have been shown at our previous exhibitions.

The viewpoint locations have been agreed with Argyll and Bute Council and NatureScot to ensure the most suitable locations are selected to illustrate the effects of the wind farm.

A full set of visualisations for each agreed viewpoint, which includes a baseline photo, a wire line and a photomontage of how the wind farm may look, have been provided as part of the Environmental Impact Assessment Report (EIAR) submitted with our application. In addition, as the turbines are over 150m, night time viewpoint locations have been agreed with Argyll and Bute Council and Nature Scot, and have also been included in the EIAR.



- Site Boundary
- Proposed Turbine
- 5 km intervals from outermost turbine
- 1 45 km from outermost turbine
- Loch Lomond and the Trossachs National Park
- --- Kintyre Way
- --- Three Lochs Way
- --- West Highland Way
- --- West Island Way
- National Cycle Network (NCN)
- NCN Link
- Core path

### Theoretical blade tip visibility (180m)

- 1 3 turbines visible
- 4 6 turbines visible
- 7 9 turbines visible
- 10 13 turbines visible

### Predicted Views

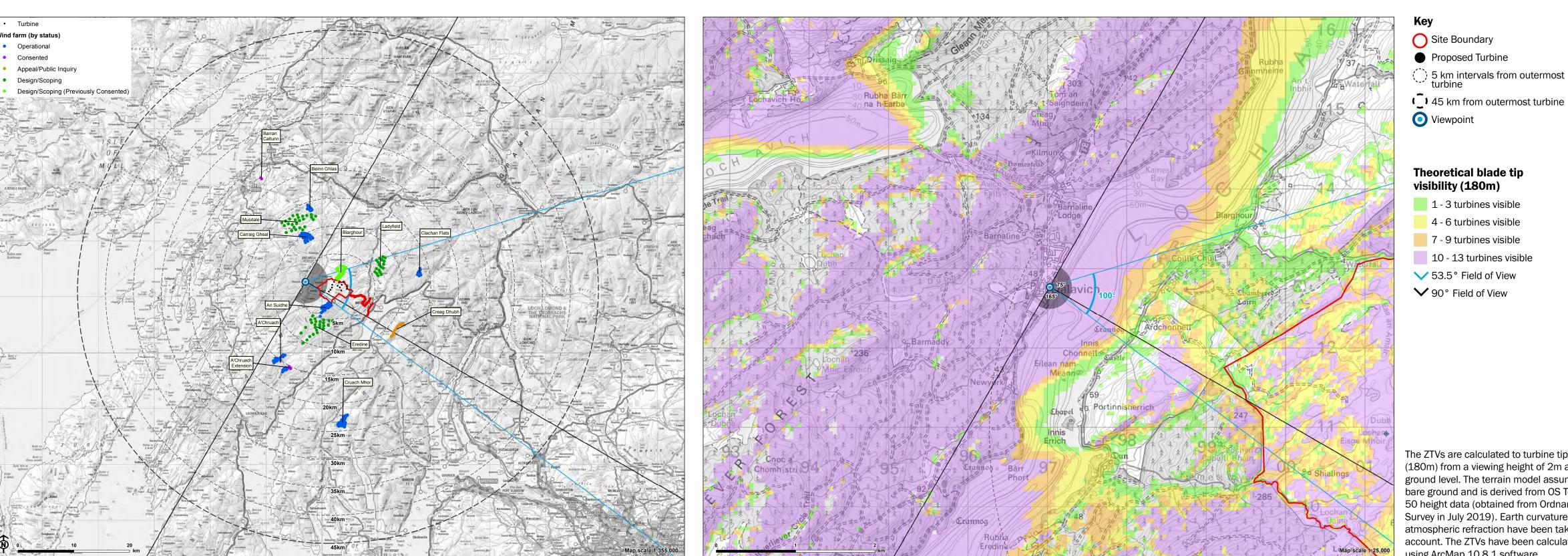
- 1 Dalavich Jetty
- 2 Inverinan
- 3 A886 at Strachur

The ZTVs are calculated to turbine tip height (180m) from a viewing height of 2m above ground level. The terrain model assumes bare ground and is derived from OS Terrain 50 height data (obtained from Ordnance Survey in July 2019). Earth curvature and atmospheric refraction have been taken into account. The ZTVs have been calculated using ArcMap 10.8.1 software.



### **VIEWPOINT LOCATION**

# **ZTV**



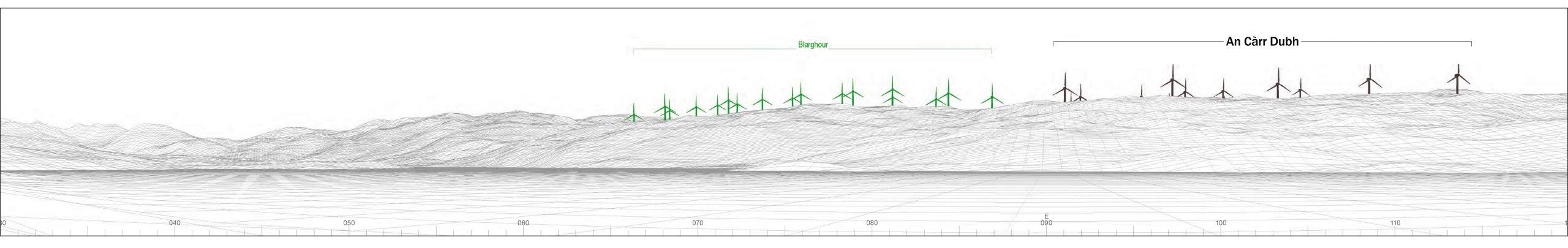
The ZTVs are calculated to turbine tip height (180m) from a viewing height of 2m above ground level. The terrain model assumes bare ground and is derived from OS Terrain 50 height data (obtained from Ordnance Survey in July 2019). Earth curvature and atmospheric refraction have been taken into account. The ZTVs have been calculated using ArcMap 10.8.1 software.



### **BASELINE PHOTOGRAPH**



### WIRELINE DRAWING



Wireline showing current proposed layout. 13 turbines @ 180m to blade tip height.

197029E 712770N OS reference: 39.26 m Direction of view: 75°

Nearest turbine: 4.63 km

Horizontal field of view: 90° (cylindrical projection) 522 mm Principal distance: Paper size:

50mm Fixed Focal Length Lens: 841 x 297 mm (half A1) Camera height: 1.5 m Correct printed image size: 820 x 260 mm Photography Date: 27/05/2021 Photography Time: 15:04:00 (GMT)

Camera:

Nikon D600

Wind Farm Developments key (by status): **Application Proposed scheme Operational** Scoping **Under construction** Appeal/PLI

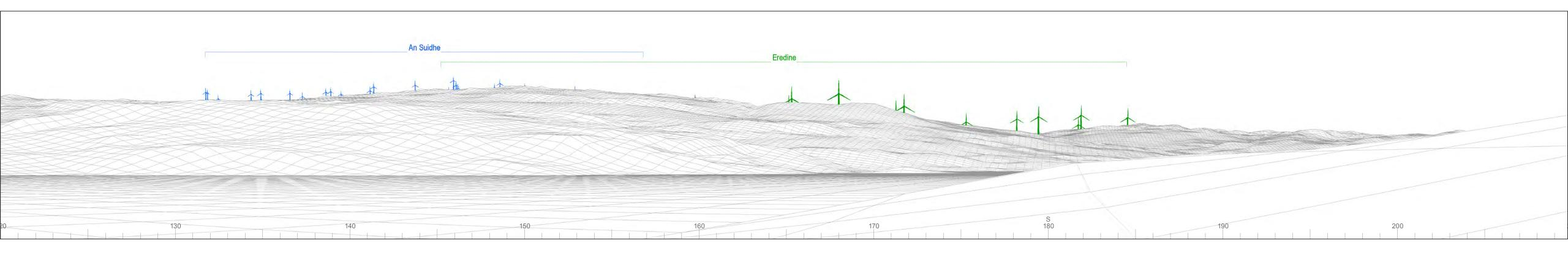
Consented



### **BASELINE PHOTOGRAPH**



## WIRELINE DRAWING



Wireline showing current proposed layout. 13 turbines @ 180m to blade tip height.

OS reference: 197029E 712770N AOD: 39.26 m

Direction of view: 165°
Nearest turbine: 4.63 km

Horizontal field of view: 90° (cylindrical projection)
Principal distance: 522 mm

Paper size: 841 x 297 mm (half A1)
Correct printed image size: 820 x 260 mm

Camera: Nikon D600

Lens: 50mm Fixed Focal Length
Camera height: 1.5 m
Photography Date: 27/05/2021
Photography Time: 15:04:00 (GMT)

Wind Farm Developments key (by status):

Proposed scheme Application
Operational Scoping
Under construction Appeal/PLI
Consented



### PREDICTED VIEW



Photomontage showing current proposed layout. 13 turbines @ 180m to blade tip height.

OS reference: 197029E 712770N AOD: 39.26 m Direction of view: 100°

Nearest turbine: 4.63 km

Horizontal field of view: 53.5° (cylindrical projection)

Principal distance: 812.5 mm

Paper size: 841 x 297 mm (half A1)
Correct printed image size: 820 x 260 mm

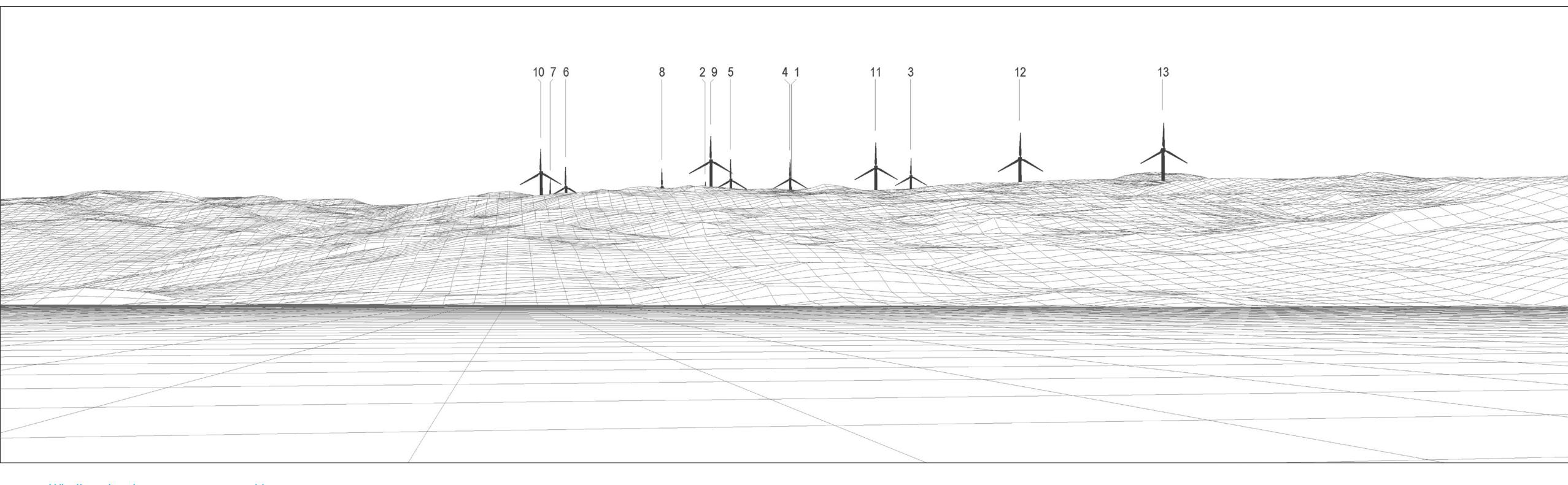
amera: Nikon D600

Lens: 50mm Fixed Focal Length
Camera height: 1.5 m

Photography Date: 27/05/2021
Photography Time: 15:04:00 (GMT)



### WIRELINE DRAWING



Wireline showing current proposed layout. 13 turbines @ 180m to blade tip height.

OS reference: 197029E 712770N AOD: 39.26 m

Direction of view: 100°

Nearest turbine: 4.63 km

Horizontal field of view: 53.5° (cylindrical projection)

Principal distance: 812.5 mm

Paper size: 841 x 297 mm (half A1)
Correct printed image size: 820 x 260 mm

Wind Farm Developments key (by status):

Proposed scheme Application

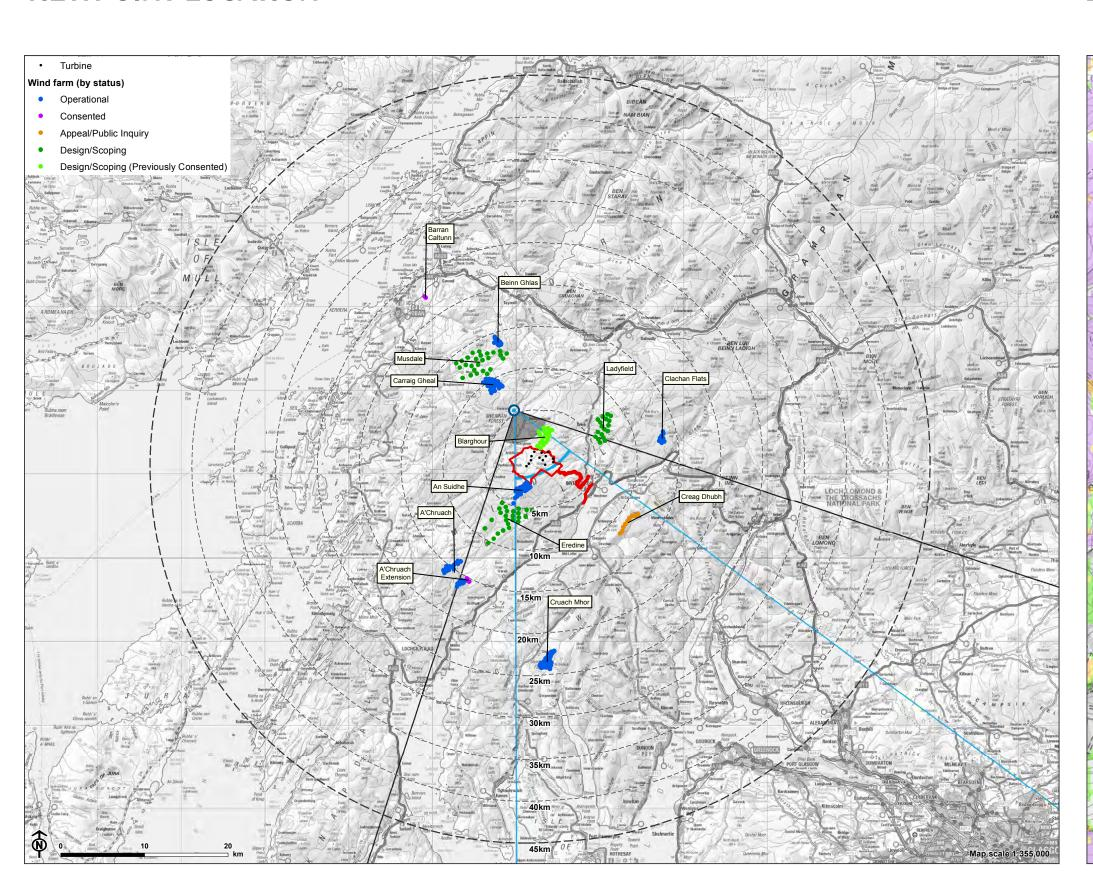
Operational Scoping

Under construction Appeal/PLI

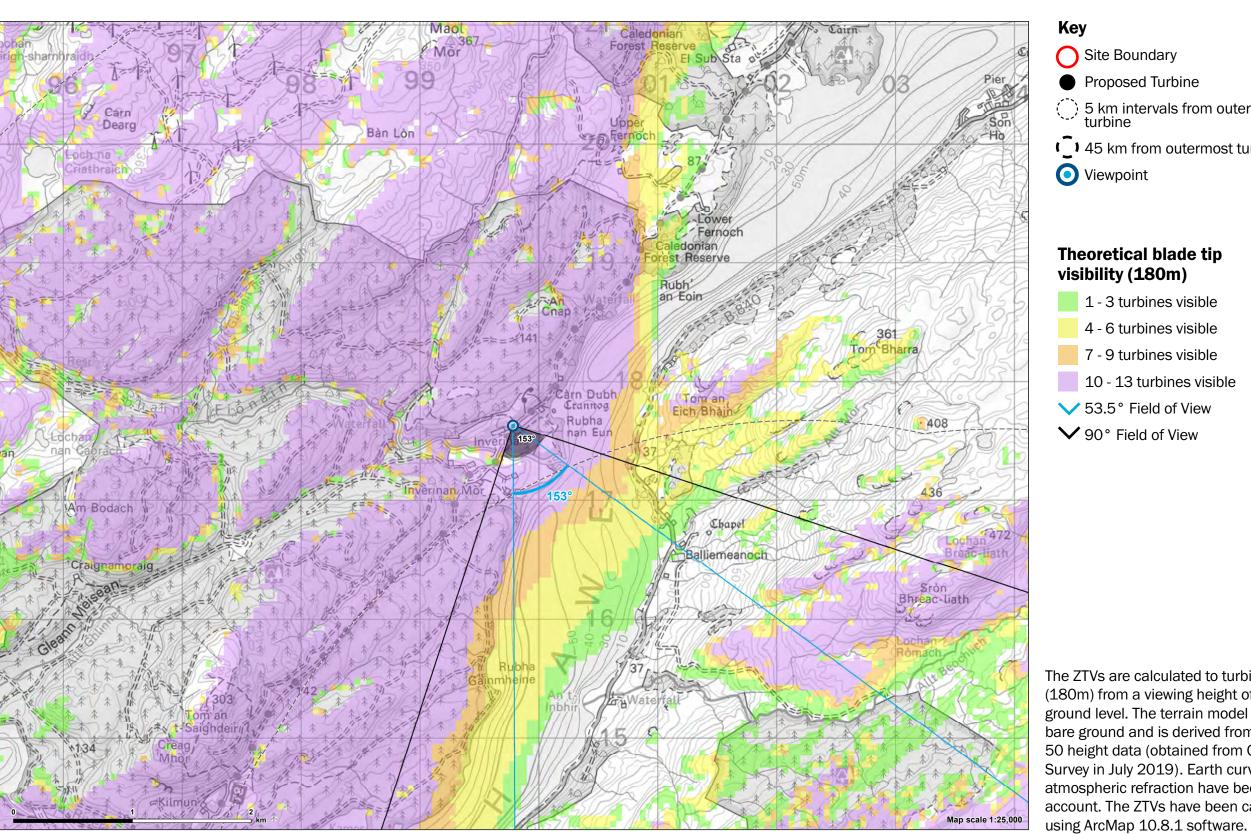
nsented



### **VIEWPOINT LOCATION**



### **ZTV**



Site Boundary

Proposed Turbine

5 km intervals from outermost turbine

1 45 km from outermost turbine

Viewpoint

### Theoretical blade tip visibility (180m)

1 - 3 turbines visible

4 - 6 turbines visible

7 - 9 turbines visible

10 - 13 turbines visible √ 53.5° Field of View

✓ 90° Field of View


The ZTVs are calculated to turbine tip height (180m) from a viewing height of 2m above ground level. The terrain model assumes bare ground and is derived from OS Terrain 50 height data (obtained from Ordnance Survey in July 2019). Earth curvature and atmospheric refraction have been taken into account. The ZTVs have been calculated



### **BASELINE PHOTOGRAPH**



### WIRELINE DRAWING



Wireline showing current proposed layout. 13 turbines @ 180m to blade tip height.

OS reference: 199781E 717634N AOD: 52.46 m Direction of view: 153°

Nearest turbine: 5.52 km

Horizontal field of view: 90° (cylindrical projection)

Principal distance: 522 mm

Paper size: 841 x 297 mm (half A1)

Correct printed image size: 820 x 260 mm

Camera: Nikon D600

Lens: 50mm Fixed Focal Length

Camera height: 1.5 m

Photography Date: 27/05/2021

Photography Time: 16:14:00 (GMT)

Wind Farm Developments key (by status):

Proposed scheme Application

Operational Scoping

Under construction Appeal/PLI

Consented



### PREDICTED VIEW



Photomontage showing current proposed layout. 13 turbines @ 180m to blade tip height.

OS reference: 199781E 717634N AOD: 52.46 m Direction of view: 153°

Nearest turbine: 5.52 km

Horizontal field of view: 53.5° (planar projection)

Principal distance: 812.5 mm

Paper pirot. 841 x 207 mm (holf A1)

Paper size: 841 x 297 mm (half A1)
Correct printed image size: 820 x 260 mm

nera: Nikon D600

Lens: 50mm Fixed Focal Length

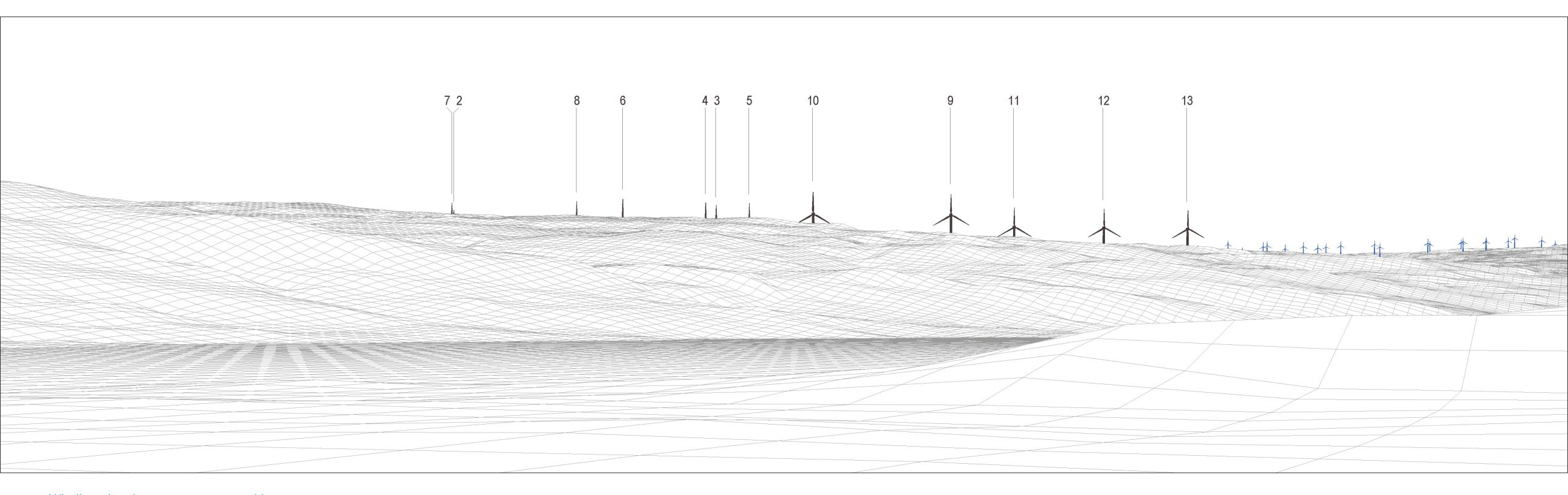
Camera height: 1.5 m

Photography Date: 27/05/2021

Photography Time: 16:14:00 (GMT)



### WIRELINE DRAWING



Wireline showing current proposed layout. 13 turbines @ 180m to blade tip height.

OS reference: 199781E 717634N AOD: 52.46 m Direction of view: 153°

Nearest turbine: 5.52 km

Horizontal field of view: 53.5° (planar projection)

Principal distance: 812.5 mm

Paper size: 841 x 297 mm (half A1)

Correct printed image size: 820 x 260 mm

Wind Farm Developments key (by status):

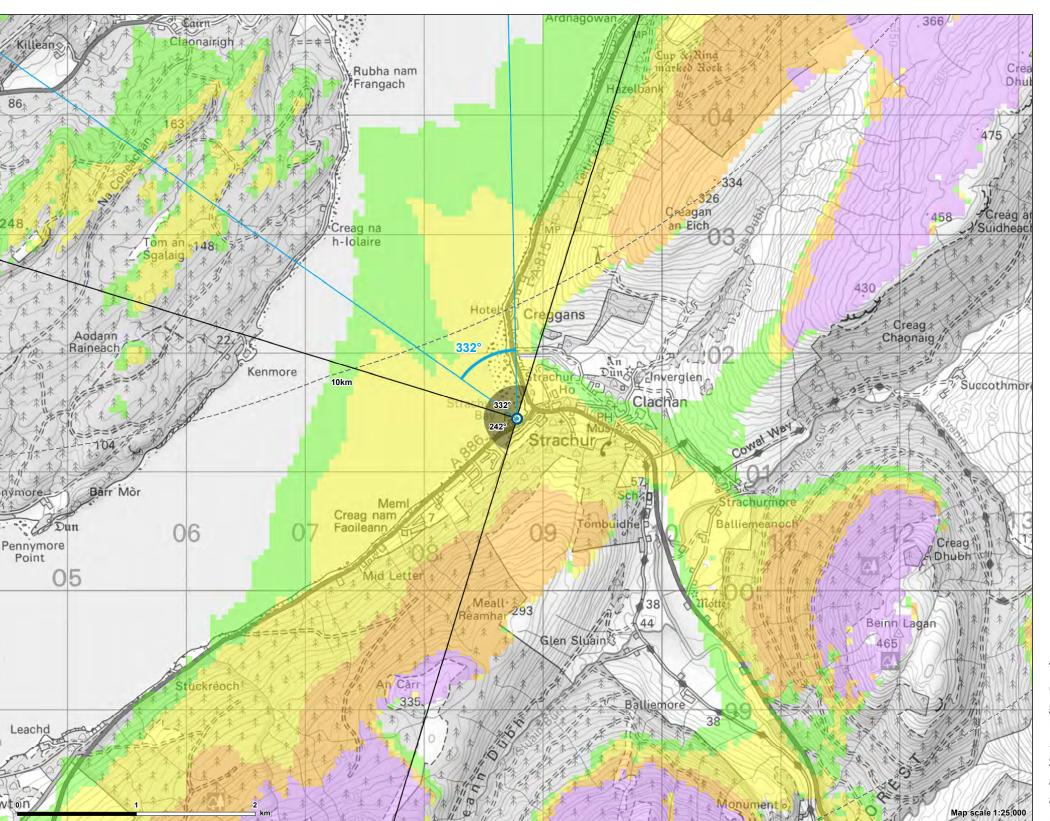
Proposed scheme Application
Operational Scoping
Under construction Appeal/PLI



### **VIEWPOINT LOCATION**

# Appeal/Public Inquiry

### ZTV



### **Ke**v

Site Boundary

Proposed Turbine

5 km intervals from outermost turbine

1 45 km from outermost turbine

Viewpoint

# Theoretical blade tip visibility (180m)

1 - 3 turbines visible

4 - 6 turbines visible

7 - 9 turbines visible

10 - 13 turbines visible

53.5° Field of View

✓ 90° Field of View


The ZTVs are calculated to turbine tip height (180m) from a viewing height of 2m above ground level. The terrain model assumes bare ground and is derived from OS Terrain 50 height data (obtained from Ordnance Survey in July 2019). Earth curvature and atmospheric refraction have been taken into account. The ZTVs have been calculated using ArcMap 10.8.1 software.



### **BASELINE PHOTOGRAPH**



### WIRELINE DRAWING



Wireline showing current proposed layout. 13 turbines @ 180m to blade tip height.

OS reference: 208779E 701453N AOD: 2.92 m Direction of view: 242°

Nearest turbine: 10.87 km

Horizontal field of view: 90° (cylindrical projection)
Principal distance: 522 mm

Paper size: 841 x 297 mm (half A1)

Correct printed image size: 820 x 260 mm

Camera: Nikon D600

Lens: 50mm Fixed Focal Length

Camera height: 1.5 m

Photography Date: 27/05/2021

Photography Time: 10:43:00 (GMT)

Wind Farm Developments key (by status):

Proposed scheme
Operational
Under construction
Consented

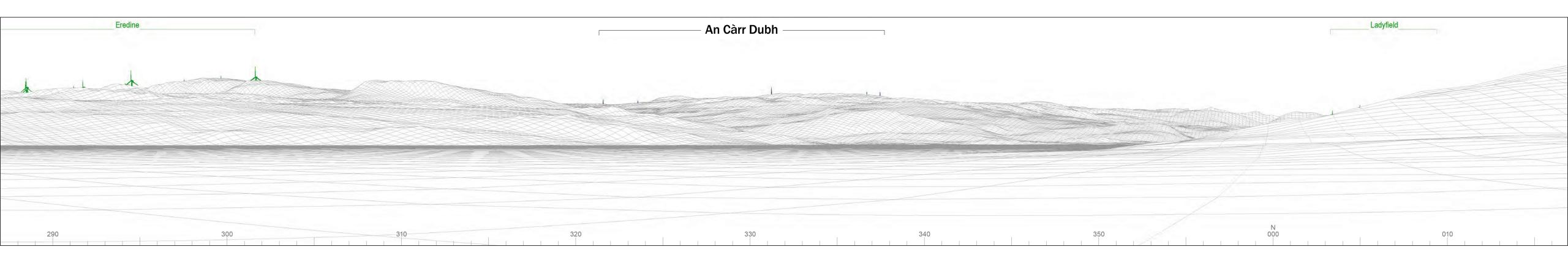
Application
Appeal/PLI
Consented



### **BASELINE PHOTOGRAPH**



### WIRELINE DRAWING



Wireline showing current proposed layout. 13 turbines @ 180m to blade tip height.

OS reference: 208779E 701453N AOD: 2.92 m

Direction of view: 332°
Nearest turbine: 10.87 km

Horizontal field of view:
Principal distance:

90° (cylindrical projection) 522 mm

Paper size: 841 x 297 mm (half A1)
Correct printed image size: 820 x 260 mm

Camera: Nikon D600

Lens: 50mm Fixed Focal Length
Camera height: 1.5 m
Photography Date: 27/05/2021
Photography Time: 10:43:00 (GMT)

Wind Farm Developments key (by status):

Proposed scheme Application
Operational Scoping
Under construction Appeal/PLI
Consented



### PREDICTED VIEW



Photomontage showing current proposed layout. 13 turbines @ 180m to blade tip height.

OS reference: 208779E 701453N AOD: 2.92 m Direction of view: 332°

Nearest turbine: 10.87 km

Horizontal field of view: 53.5° (planar projection)

Principal distance: 812.5 mm

Paper size: 841 x 297 mm (half A1)

Correct printed image size: 820 x 260 mm

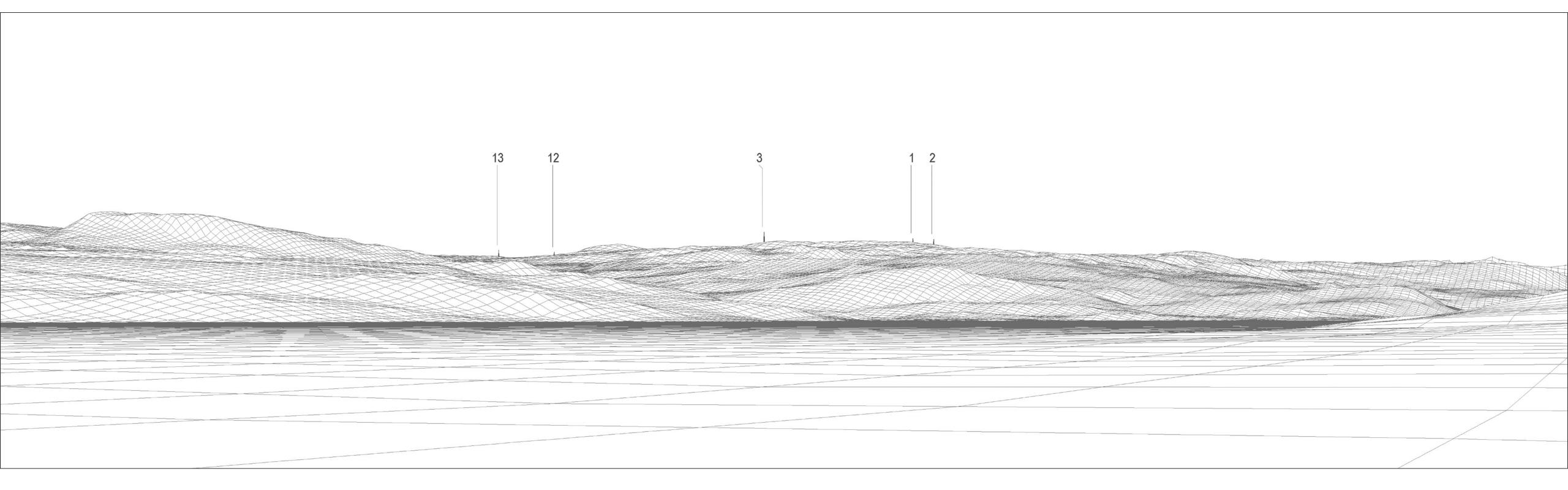
Lens: 50mm Fixed Focal Length
Camera height: 1.5 m
Photography Date: 27/05/2021
Photography Time: 10:43:00 (GMT)

Camera:

Nikon D600



### WIRELINE DRAWING



Wireline showing current proposed layout. 13 turbines @ 180m to blade tip height.

OS reference: 208779E 701453N AOD: 2.92 m

Direction of view: 332°

Nearest turbine: 10.87 km

Horizontal field of view: 53.5° (planar projection)

Principal distance: 812.5 mm

Paper size: 841 x 297 mm (half A1)

Correct printed image size: 820 x 260 mm

Wind Farm Developments key (by status):

Proposed scheme
Operational
Under construction

Appeal/PLI

nsented