



OS reference: 210318E 710595N
AOD: 314.51 m
Direction of view: 278°
Nearest turbine: 5.90 km



OS reference: 221830E 707965N
AOD: 890.74 m
Direction of view: 281°
Nearest turbine: 17.69 km

Horizontal field of view: 53.5° (planar projection)
Principal distance: 812.5 mm

Paper size: 841 x 297 mm (half A1)
Correct printed image size: 820 x 260 mm




OS reference: 169069E 704495N AOD: 444.46 m Direction of view: 78°
Nearest turbine: 32.84 km

Horizontal field of view: 53.5° (planar projection)
Principal distance: 812.5 mm

Paper size: 841 x 297 mm (half A1)
Correct printed image size: 820 x 260 mm


Wind Farm Developments key (by status): Proposed scheme Operational



OS reference: 205301E 746030N
AOD: 923.14 m
Direction of view: 184°
Nearest turbine: 33.46 km

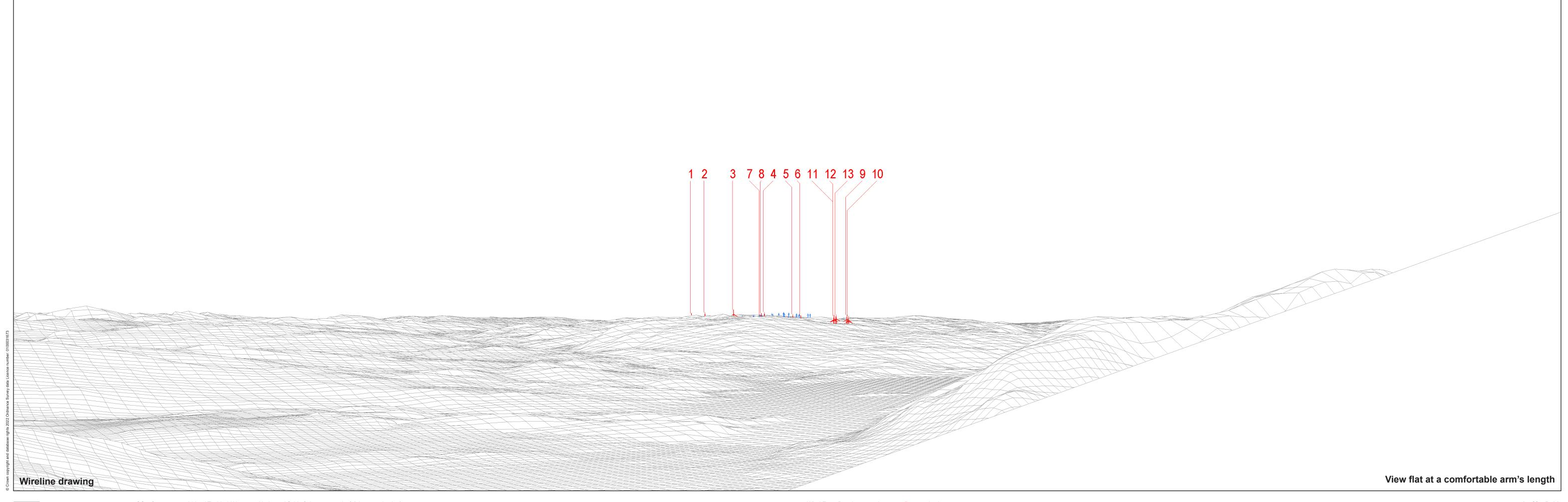
Horizontal field of view: 53.5° (planar projection)
Principal distance: 812.5 mm

Paper size: 841 x 297 mm (half A1)
Correct printed image size: 820 x 260 mm






OS reference: 222969E 745445N
AOD: 1046.59 m
Direction of view: 211°
Nearest turbine: 37.99 km






OS reference: 216552E 733732N
AOD: 707.08 m
Direction of view: 212°
Nearest turbine: 24.65 km






OS reference: 227073E 719223N
AOD: 761.84 m
Direction of view: 253°
Nearest turbine: 23.78 km



OS reference: 182352E 693026N
AOD: 6 m
Direction of view: 47°
Nearest turbine: 26.04 km

Horizontal field of view: 53.5° (planar projection)
Principal distance: 812.5 mm
Paper size: 841 x 297 mm (half A1)
Correct printed image size: 820 x 260 mm

Wind Farm Developments key (by status): Proposed scheme Operational



OS reference: 179661E 692544N AOD: 14.53 m Direction of view: 50° Nearest turbine: 28.37 km

Horizontal field of view: 53.5° (planar projection)
Principal distance: 812.5 mm
Paper size: 841 x 297 mm (half A1)
Correct printed image size: 820 x 260 mm


Wind Farm Developments key (by status): Proposed scheme Operational



OS reference: 181822E 690729N
AOD: 207.97 m
Direction of view: 45°
Nearest turbine: 28.03 km


Horizontal field of view: 53.5° (planar projection)
Principal distance: 812.5 mm


Paper size: 841 x 297 mm (half A1)
Correct printed image size: 820 x 260 mm






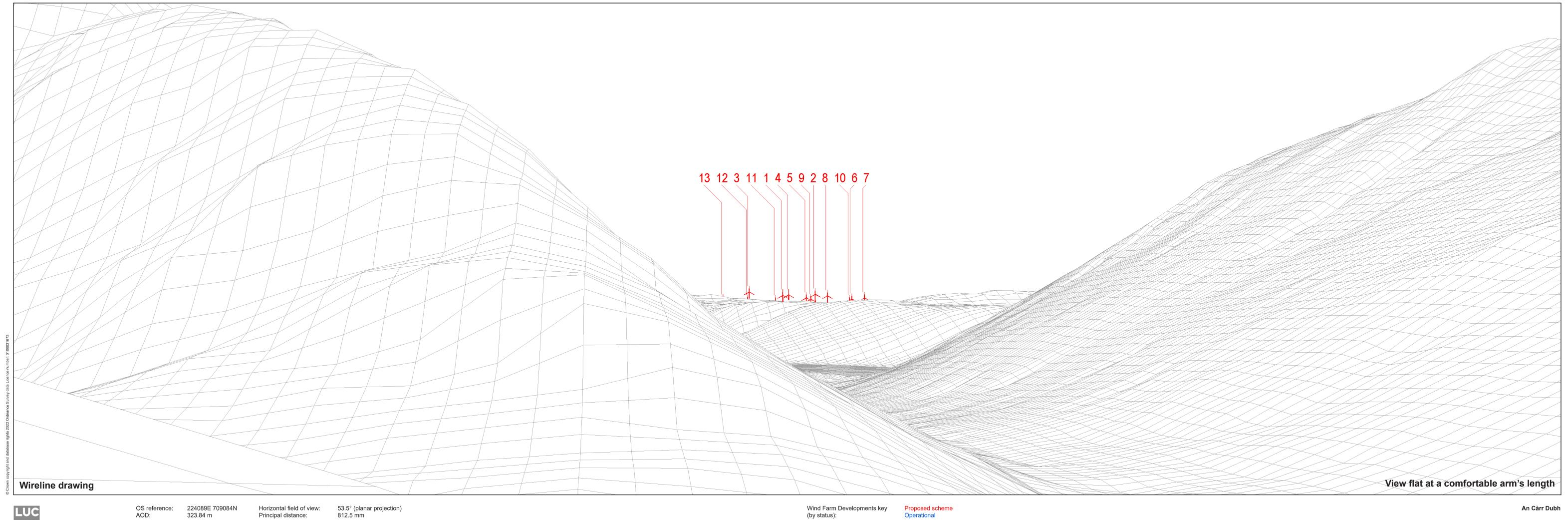
OS reference: 201375E 696366N
AOD: 160.92 m
Direction of view: 5°
Nearest turbine: 14.55 km






Direction of view: 253°
Nearest turbine: 40.78 km





OS reference: 224089E 709084N
AOD: 323.84 m
Direction of view: 277°
Nearest turbine: 19.75 km



OS reference: 180020E 692380N
AOD: 76.76 m
Direction of view: 50°
Nearest turbine: 28.20 km

Horizontal field of view: 53.5° (planar projection)
Principal distance: 812.5 mm
Paper size: 841 x 297 mm (half A1)
Correct printed image size: 820 x 260 mm