

An Càrr Dubh Wind Farm for Car Duibh Wind Farm Ltd



Viewpoint CH14 - Loch an Eilein Duibh enclosures (WK-1)

Site boundary

Turbine layout

5km intervals from outermost turbines

| 45km from outermost turbines

Viewpoint

Theoretical blade tip visibility (180m)

1-3 turbines visible

4-6 turbines visible

7-9 turbines visible

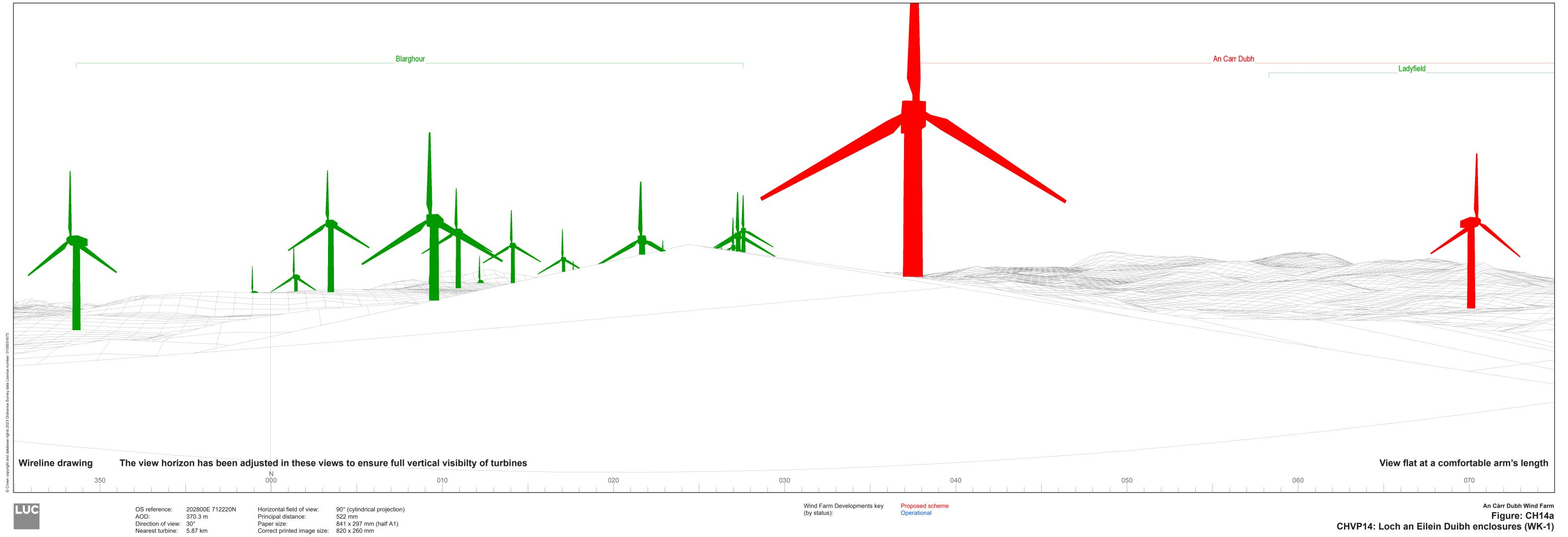
10-13 turbines visible

/ 53.5° Field of View

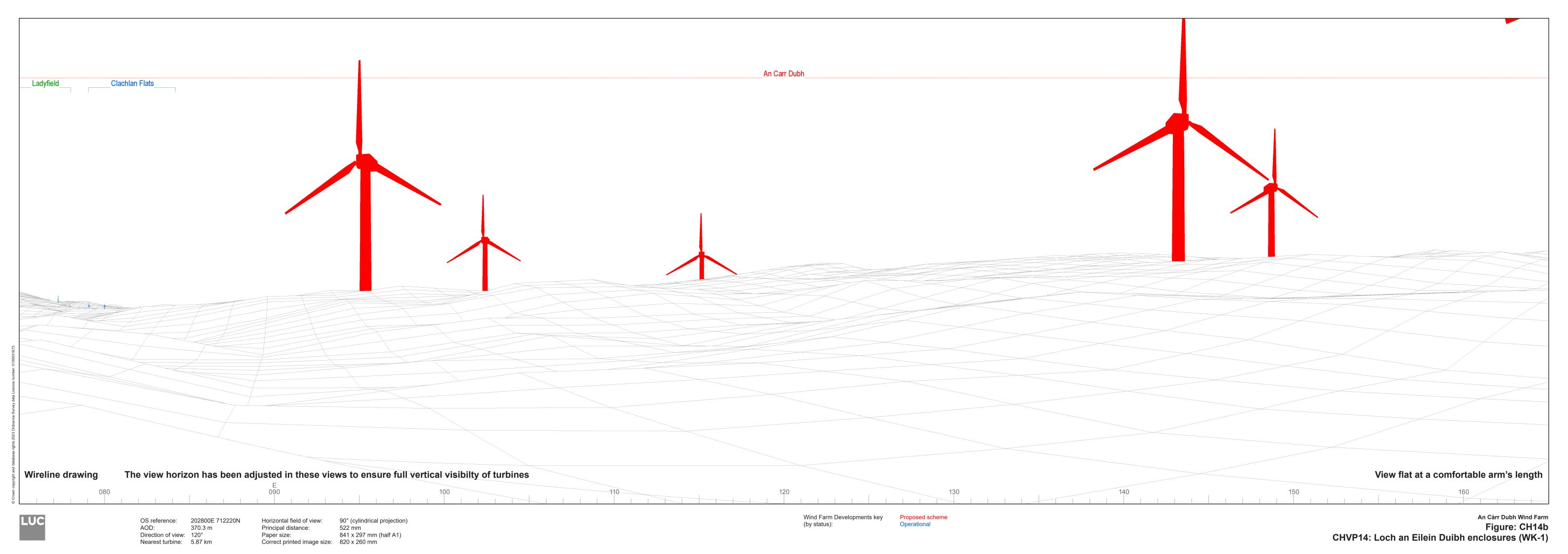
√ 90° Field of View

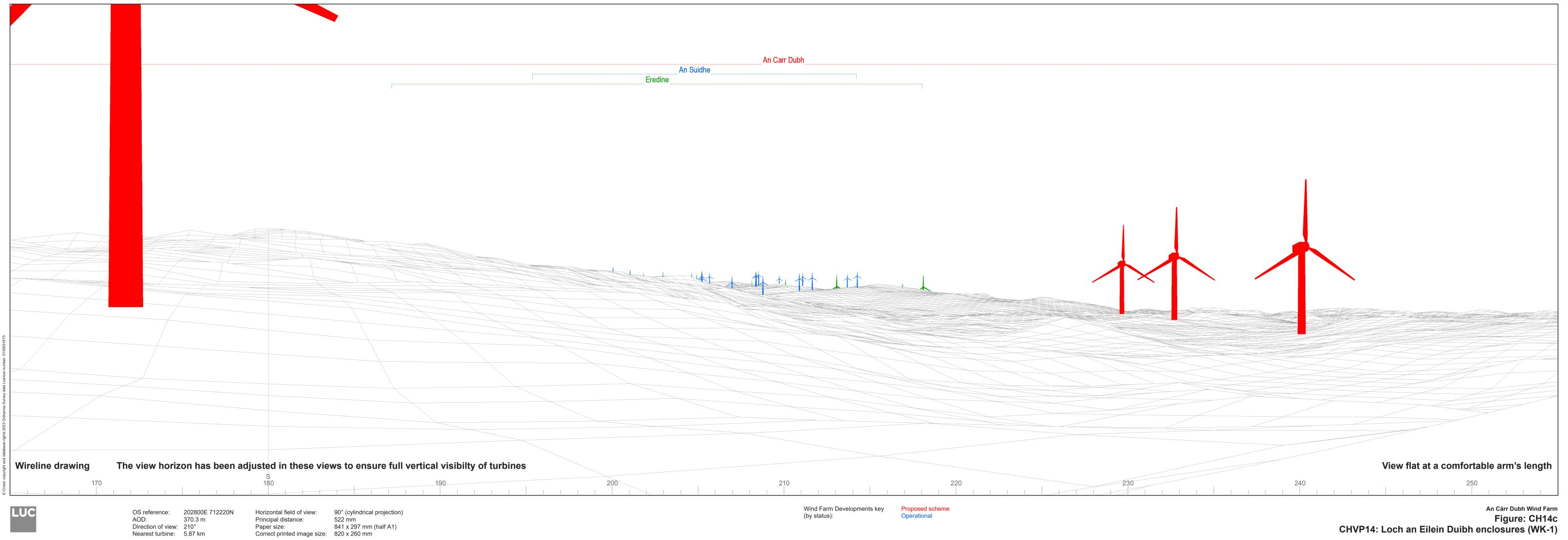
The ZTV is calculated to turbine tip height (180m) from a viewing height of 2m above ground level. The terrain model assumes bare ground and is derived from OS Terrain 50 height data (obtained from Ordnance Survey in July 2019). Earth curvature and atmospheric refraction have been taken into account. The ZTV was calculated using ArcMap 10.8.1 software.





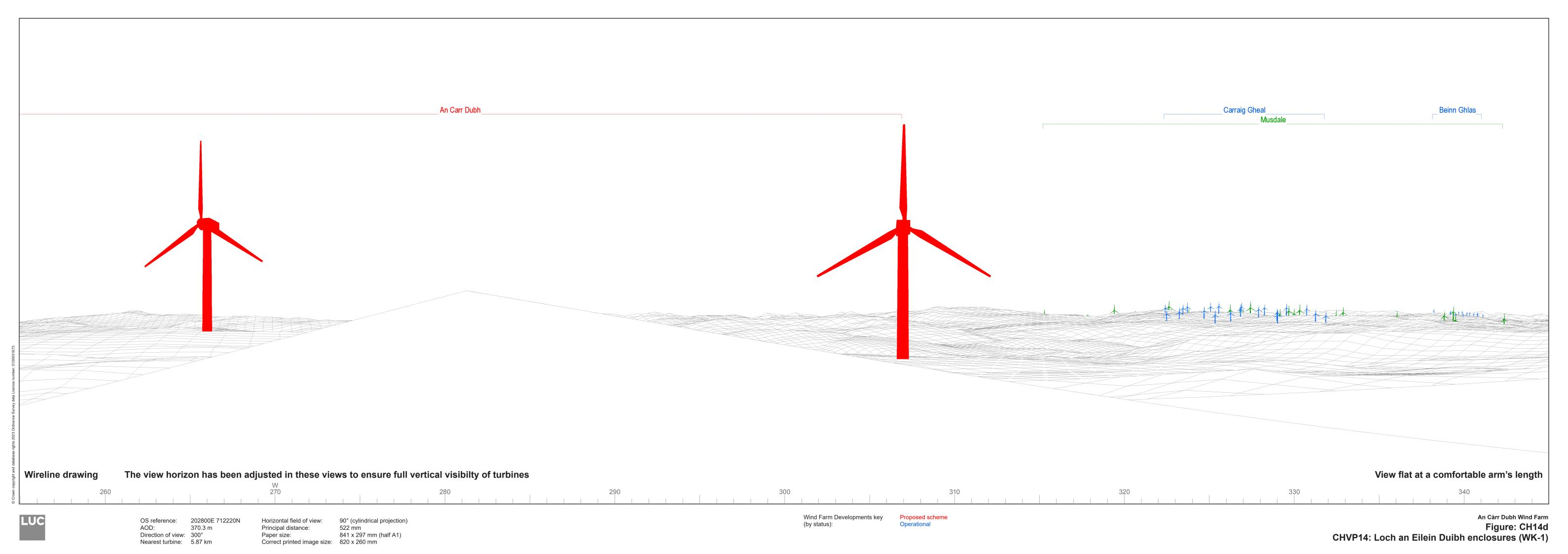
Direction of view: 30°
Nearest turbine: 5.87 km

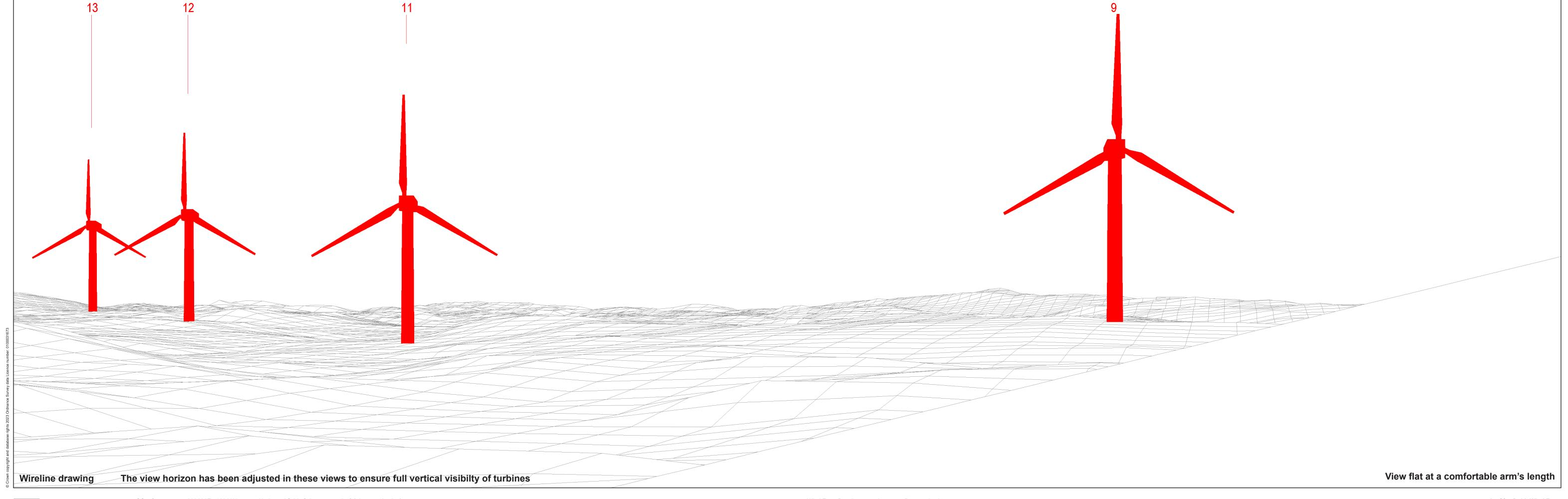




Direction of view: 210° Nearest turbine: 5.87 km

CHVP14: Loch an Eilein Duibh enclosures (WK-1)







OS reference: 202800E 712220N
AOD: 370.3 m
Direction of view: 254°
Nearest turbine: 5.87 km

Horizontal field of view: 53.5° (planar projection)
Principal distance: 812.5 mm
Paper size: 841 x 297 mm (half A1)
Correct printed image size: 820 x 260 mm

Wind Farm Developments key (by status): Proposed scheme Operational


An Càrr Dubh Wind Farm Figure: CH14e CHVP14: Loch an Eilein Duibh enclosures (WK-1)

View flat at a comfortable arm's length The view horizon has been adjusted in these views to ensure full vertical visibilty of turbines Wireline drawing An Càrr Dubh Wind Farm Proposed scheme Operational

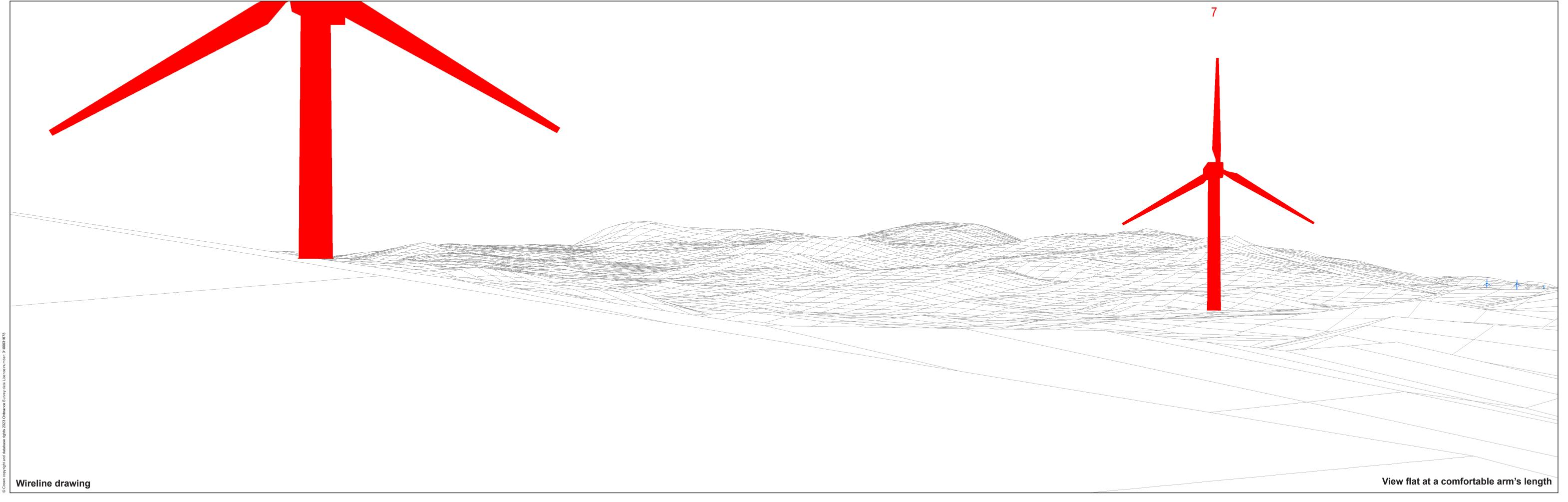
OS reference: 202800E 712220N
AOD: 370.3 m
Direction of view: 307.5°
Nearest turbine: 5.87 km

Horizontal field of view: 53.5° (planar projection)
Principal distance: 812.5 mm
Paper size: 841 x 297 mm (half A1)
Correct printed image size: 820 x 260 mm

Wind Farm Developments key (by status):



Wind Farm Developments key (by status):



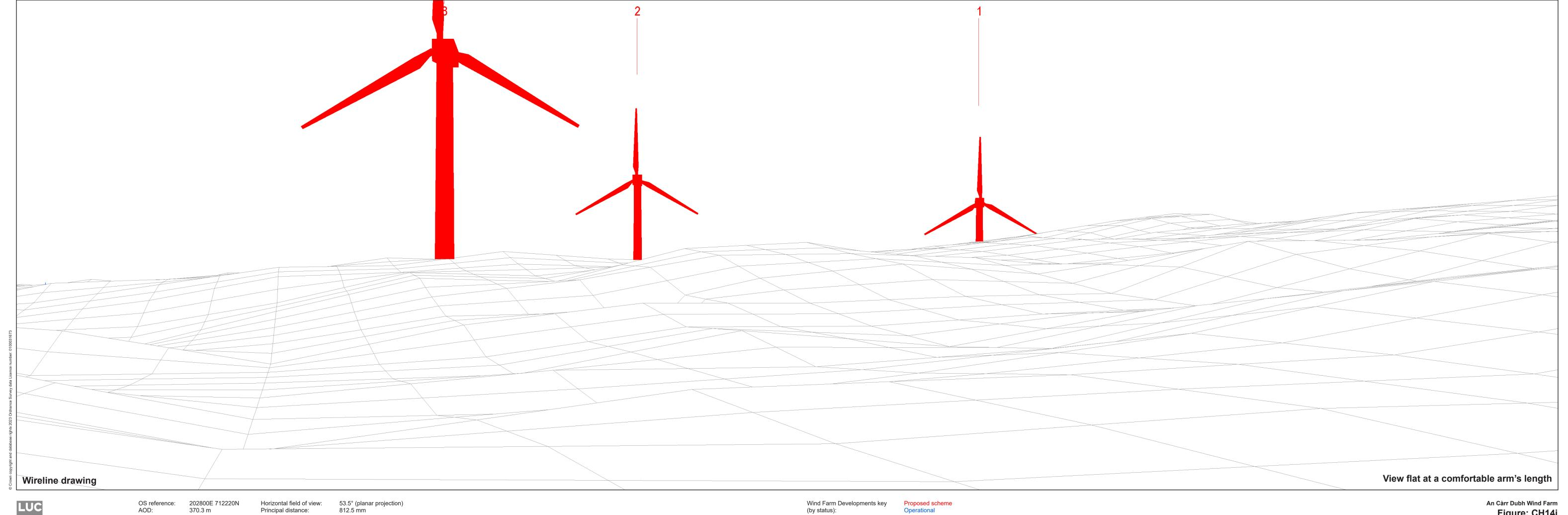


OS reference: 202800E 712220N
AOD: 370.3 m
Direction of view: 54.5°
Nearest turbine: 5.87 km

Horizontal field of view: 53.5° (planar projection)
Principal distance: 812.5 mm

Paper size: 841 x 297 mm (half A1)
Correct printed image size: 820 x 260 mm

Wind Farm Developments key (by status): Proposed scheme Operational




OS reference: 202800E 712220N
AOD: 370.3 m
Direction of view: 108°
Nearest turbine: 5.87 km

Horizontal field of view: 53.5° (planar projection)
Principal distance: 812.5 mm

Paper size: 841 x 297 mm (half A1)
Correct printed image size: 820 x 260 mm

Figure: CH14i
CHVP14: Loch an Eilein Duibh enclosures (WK-1)



OS reference: 202800E 712220N
AOD: 370.3 m
Direction of view: 161.5°
Nearest turbine: 5.87 km

Horizontal field of view: 53.5° (planar projection)
Principal distance: 812.5 mm

Paper size: 841 x 297 mm (half A1)
Correct printed image size: 820 x 260 mm

Figure: CH14j CHVP14: Loch an Eilein Duibh enclosures (WK-1)