

247169 558221 5m AOD 293° 25.20km

Horizontal field of view: Principal distance: Paper size: Correct printed image size:

53.5° (planar projection)Camera:812.5mmLens:841 x 297 mmCamera he200200 820 x 260 mm

Camera height: Date and time:

Nikon D750 50mm (Nikon AF 50mm f/1.4) 1.5m AGL 30/03/2020 12:47

at at a com





State of the second

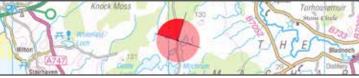
Artfield Forest Wind Farm Environmental Impact Assessment Report

		na seresti di se seresti antici da se ser da se seres di se si da si da si da si se seresti antico se se seres	a na managana na katala na kata	L A. chine ika wata wakaki kuda	nea bandat tilleann silwithe southe		
Baseline Photograph	Communda	Clashamhar	Extent of central 50mm frame use Extent of 53.5° planar p Artfield Forest	anorama			
	Carscreugh			Kilgallioch	Airies		
	ad Artfield Earont Turbings Shown in Dad						
Wireline Drawing showing Operational and Consented Cumulative Sites - Propose Figure: 5.16a Viewpoint 8: Fell Loch Artfield Forest Wind Farm Environmental Impact Assessment	RAMBOLL	Wind Farm Status Turbine Colour Key	Consented Operational OS reference: Eye Level: Direction of view: Distance to Development:	230591 555297 78m AOD 332° 13.48km	Horizontal field of view: Principal distance:	(90° cylindrical projection) 812.5mm	Camera:NikonLens:50mmCamera height:1.5mmDate and time:29/03









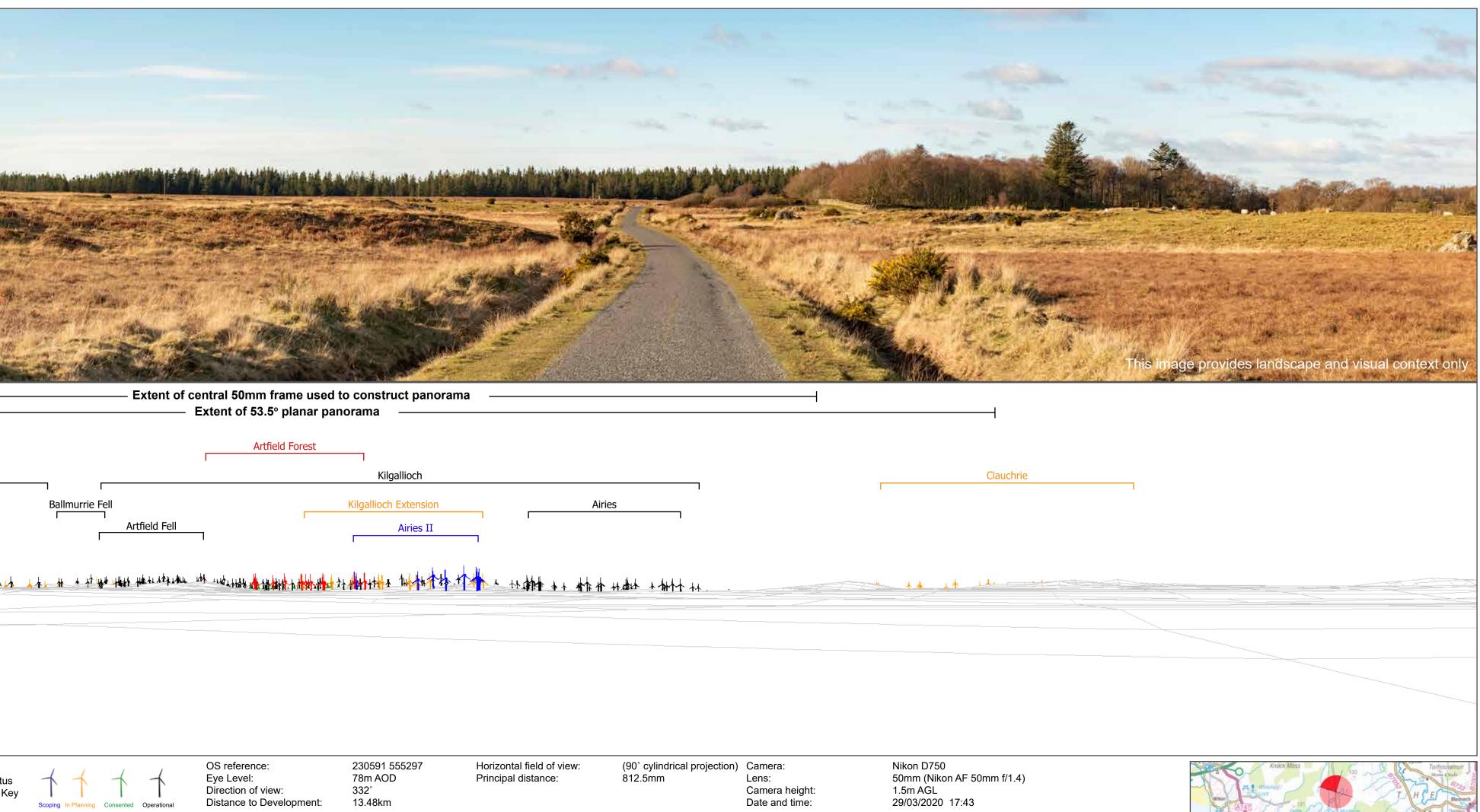


Date and time:

29/03/2020 17:43



Baseline Photograph		
	Carscreugh	Glenchamber
	Libhih Abh A	<u> </u>
Wireline Drawing - Proposed Artfield Forest Turbines Shown In Red Figure: 5.16c Viewpoint 8: Fell Loch		
Artfield Forest Wind Farm Environmental Impact As	sessment Report	Wind Farm Statu Turbine Colour K





Distance to Development:

13.48km

Camera height: Date and time:

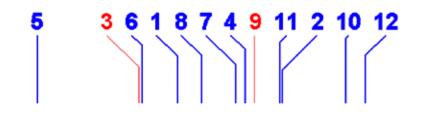


Wireline

Figure: 5.16e Viewpoint 8: Fell Loch



Artfield Forest Wind Farm Environmental Impact Assessment Report



e de la sus la definitación de la sub-

OS reference: Eye Level: Direction of view: Distance to Development: 13.48km

230591 555297 78m AOD 332°

Horizontal field of view: Principal distance: Paper size: Correct printed image size: 820 x 260 mm

53.5° (planar projection) 812.5mm 841 x 297 mm

View flat at a comfortable arm's length



230591 555297 78m AOD 332° 13.48km

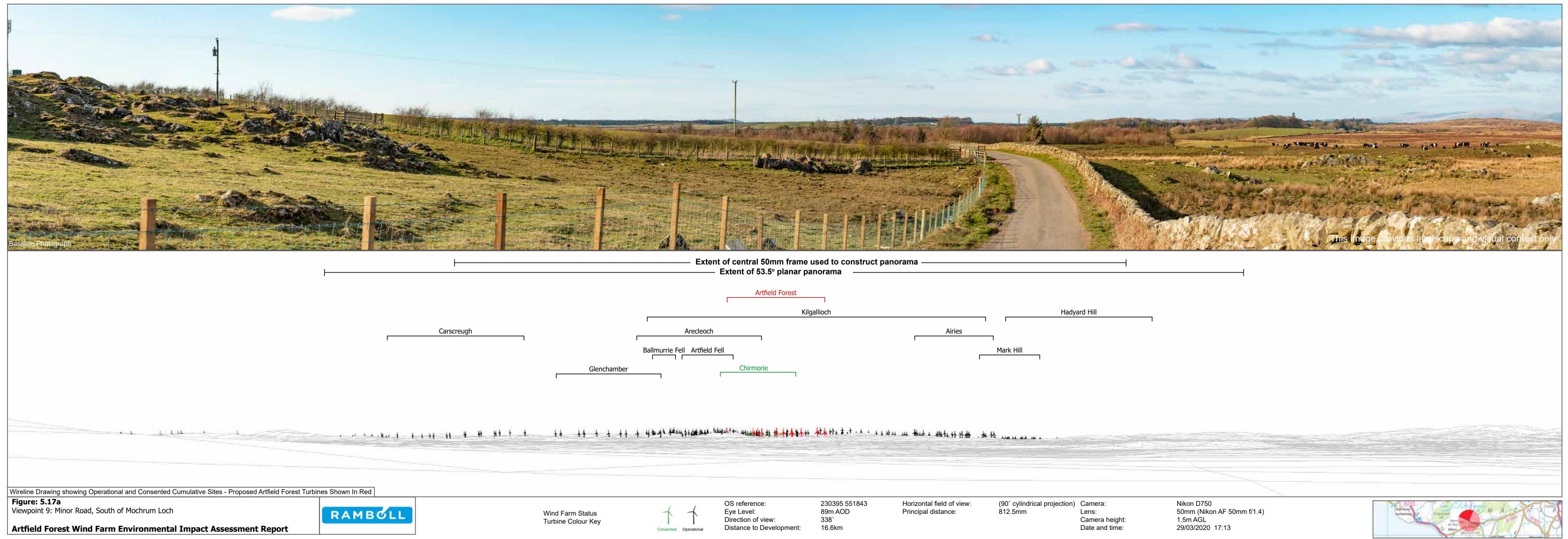
Horizontal field of view: Principal distance: Paper size: Correct printed image size:

53.5° (planar projection) 812.5mm 841 x 297 mm 820 x 260 mm

Camera: Lens: Camera height: Date and time: Nikon D750 50mm (Nikon AF 50mm f/1.4) 1.5m AGL 29/03/2020 17:43



Figure: 5.16f Viewpoint 8: Fell Loch





230395 551843 89m AOD 68° 16.6km

Horizontal field of view: Principal distance:

(90° cylindrical projection) Camera: 812.5mm

Lens: Camera height: Date and time:

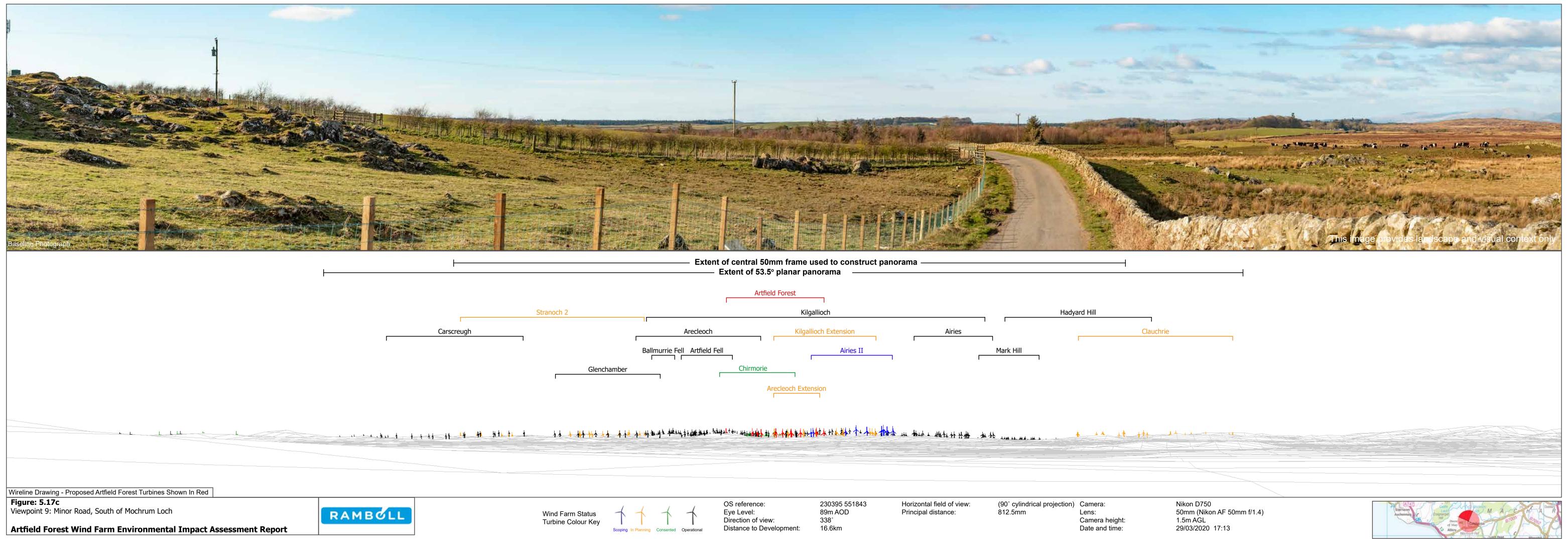
Nikon D750 50mm (Nikon AF 50mm f/1.4) 1.5m AGL 29/03/2020 17:13




Wind Farm Status Turbine Colour Key

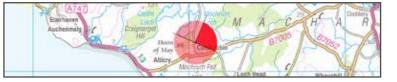
Figure: 5.17b Viewpoint 9: Minor Road, South of Mochrum Loch







Wireline Drawing



OS reference: Eye Level: Direction of view: Distance to Development:

230395 551843 89m AOD 68° 16.6km

Horizontal field of view: Principal distance:

(90° cylindrical projection) Camera: 812.5mm

Lens: Camera height: Date and time: Nikon D750 50mm (Nikon AF 50mm f/1.4) 1.5m AGL 29/03/2020 17:13



Wind Farm Status Turbine Colour Key

Figure: 5.17d Viewpoint 9: Minor Road, South of Mochrum Loch

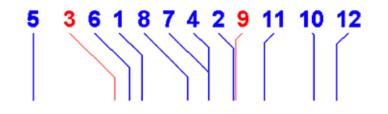


Wireline

Figure: 5.17e Viewpoint 9: Minor Road, South of Mochrum Loch



Artfield Forest Wind Farm Environmental Impact Assessment Report





OS reference: Eye Level: Direction of view: Distance to Development: 230395 551843 89m AOD 338° 16.6km

Horizontal field of view: Principal distance: Paper size: Correct printed image size: 820 x 260 mm

53.5° (planar projection) 812.5mm 841 x 297 mm

View flat at a comfortable arm's length



230395 551843 89m AOD 338° 16.6km

Horizontal field of view: Principal distance: Paper size: Correct printed image size:

53.5° (planar projection) 812.5mm 841 x 297 mm 820 x 260 mm

Camera: Lens: Camera height: Date and time:

Nikon D750 50mm (Nikon AF 50mm f/1.4) 1.5m AGL 29/03/2020 17:13

Figure: 5.17f Viewpoint 9: Minor Road, South of Mochrum Loch


RAMBOLL

Wireline

Figure: 5.17g Viewpoint 9: Minor Road, South of Mochrum Loch



Artfield Forest Wind Farm Environmental Impact Assessment Report





OS reference: Eye Level: Direction of view: Distance to Development: 230395 551843 89m AOD 338° 16.6km

Horizontal field of view: Principal distance: Paper size: Correct printed image size: 820 x 260 mm

53.5° (planar projection) 812.5mm 841 x 297 mm

View flat at a comfortable arm's length



230395 551843 89m AOD 338° 16.6km

Horizontal field of view: Principal distance: Paper size: Correct printed image size:

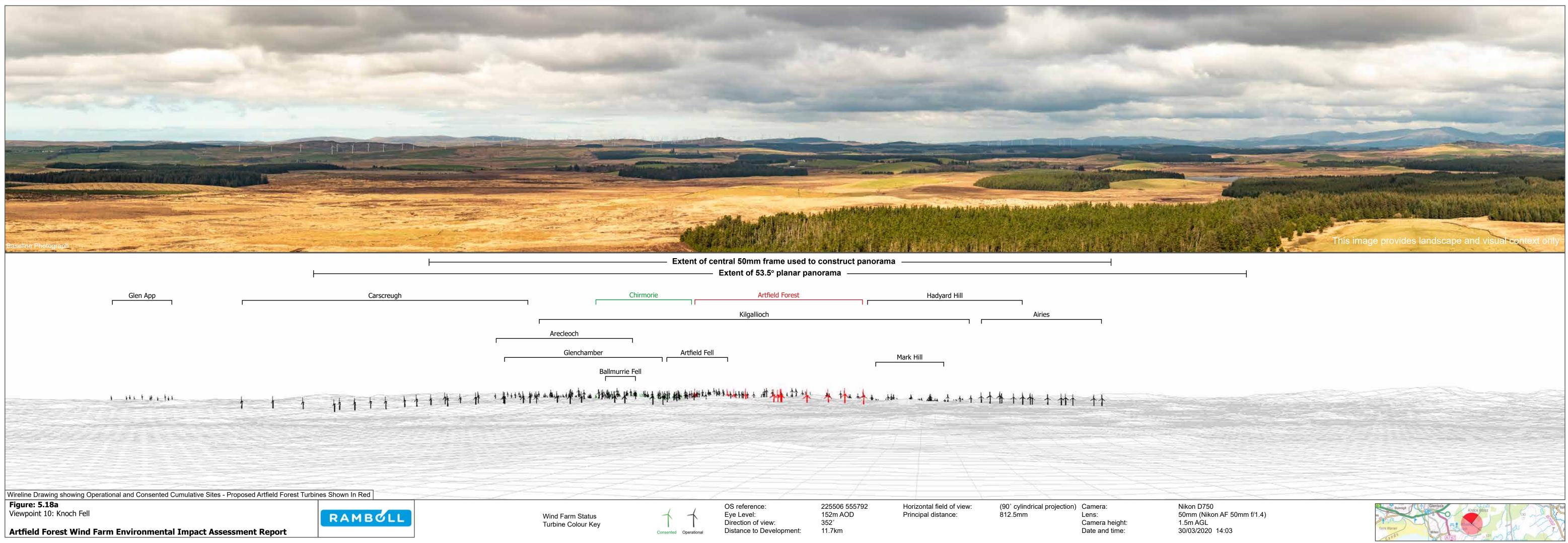
53.5° (planar projection) 812.5mm 841 x 297 mm 820 x 260 mm

Camera: Lens: Camera height: Date and time:

Nikon D750 50mm (Nikon AF 50mm f/1.4) 1.5m AGL 29/03/2020 17:13

Figure: 5.17h Viewpoint 9: Minor Road, South of Mochrum Loch







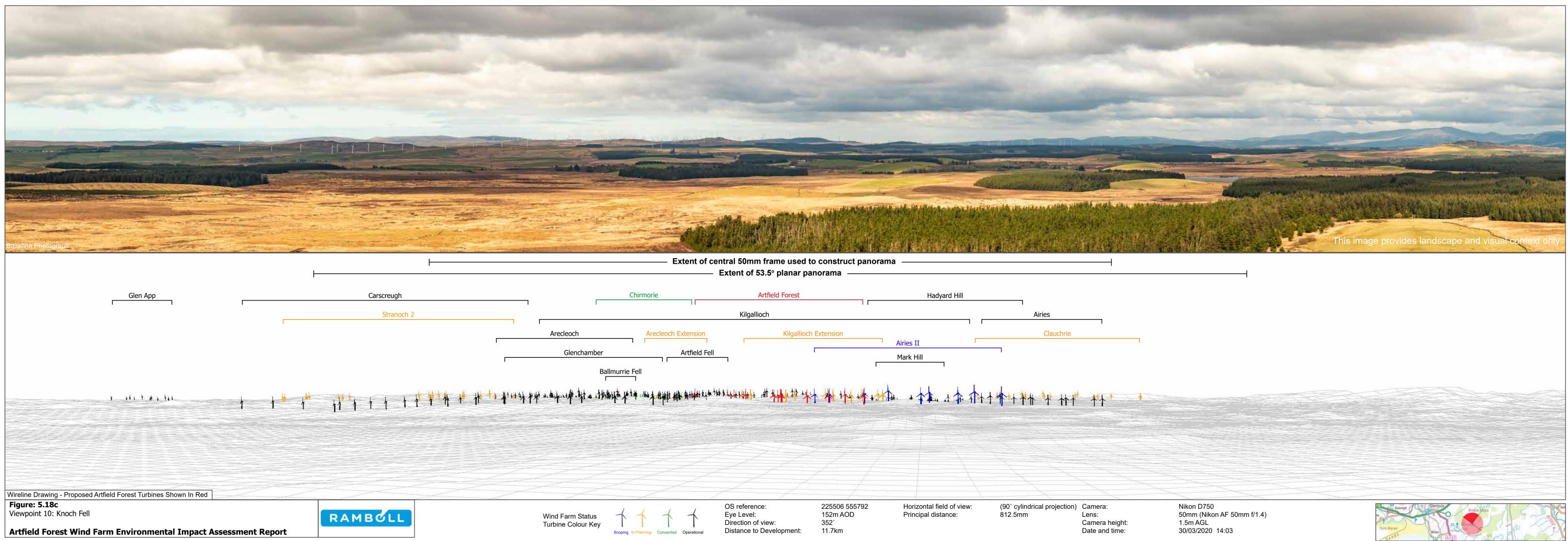
225506 555792 82m AOD 352° 11.7km

Nikon D750 50mm (Nikon AF 50mm f/1.4) 1.5m AGL (90° cylindrical projection) Camera: Horizontal field of view: Principal distance: 812.5mm Lens: Camera height: 30/03/2020 14:03 Date and time: Operational

Wind Farm Status Turbine Colour Key

RAMBOLL

Figure: 5.18b Viewpoint 10: Knoch Fell



Chirmorie	Artfield Forest	Hadyard Hill		
	Kilgallioch		Airies	
Arecleoch Extensi	on Kilgallioch Extension	· · · _	Clauchrie	
Artfiel	d Fell	Airies II Mark Hill		
murrie Fell				
		the she is the		
TT TT	and the start start start start is	Lalend and a strate of the U.	በገግ ተዋጠቀቀ ተ	
				~~~~



Camera height: Date and time:

Nikon D750 50mm (Nikon AF 50mm f/1.4) 1.5m AGL 30/03/2020 14:03



Wind Farm Status Turbine Colour Key









Direction of view: Distance to Development:

262° 11.7km

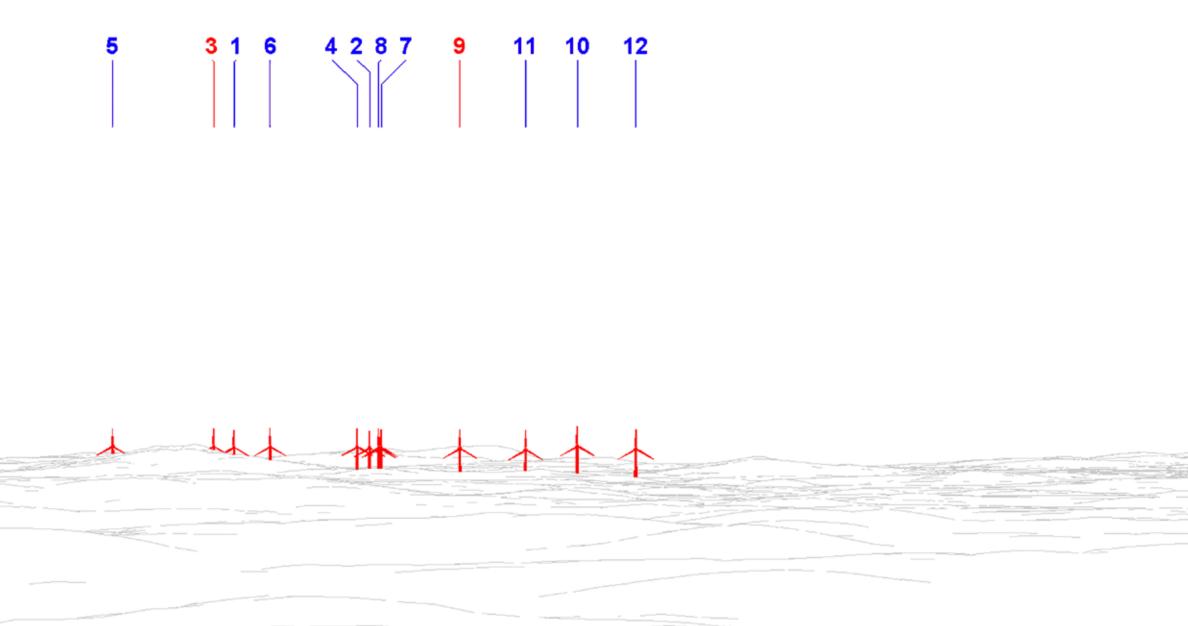
Camera height: Date and time:

1.5m AGL 30/03/2020 14:03



Wind Farm Status Turbine Colour Key





225506 555792 152m AOD 352°

Horizontal field of view: Principal distance: Paper size: Correct printed image size: 820 x 260 mm

53.5° (planar projection) 812.5mm 841 x 297 mm

View flat at a comfortable arm's length



225506 555792 152m AOD 352° 11.7km

Horizontal field of view: Principal distance: Paper size: Correct printed image size:

53.5° (planar projection) 812.5mm 841 x 297 mm 820 x 260 mm

Camera: Lens: Camera height: Date and time:

Nikon D750 50mm (Nikon AF 50mm f/1.4) 1.5m AGL 30/03/2020 14:03


at at a comfortable arm's length





Artfield Forest Wind Farm Environmental Impact Assessment Report

A that the state of the state of the




225506 555792 152m AOD 352°

Horizontal field of view: Principal distance: Paper size: Correct printed image size: 820 x 260 mm

53.5° (planar projection) 812.5mm 841 x 297 mm

View flat at a comfortable arm's length



Horizontal field of view: Principal distance: Paper size: Correct printed image size:

53.5° (planar projection) 812.5mm 841 x 297 mm 820 x 260 mm

Camera: Lens: Camera height: Date and time:

Nikon D750 50mm (Nikon AF 50mm f/1.4) 1.5m AGL 30/03/2020 14:03

at a comfortable arm's length

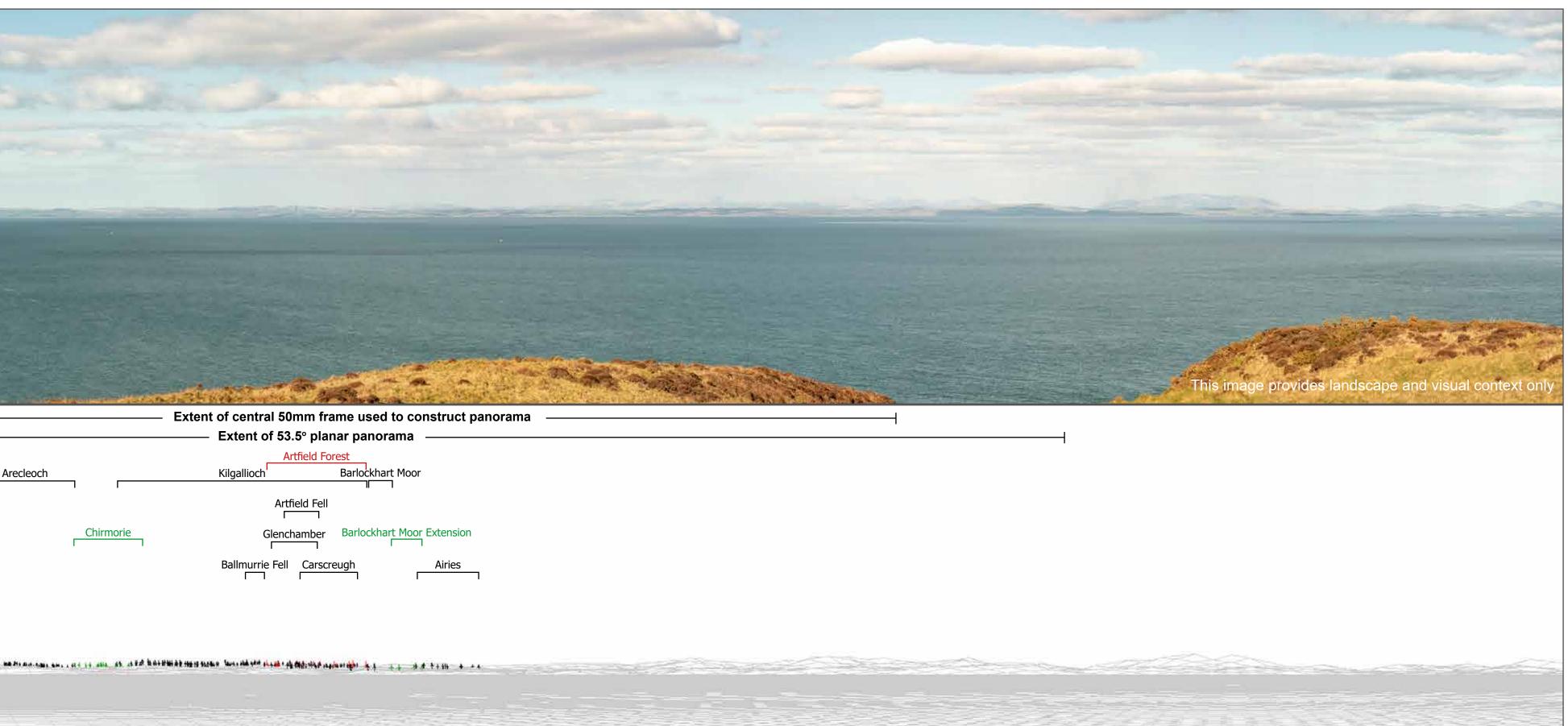


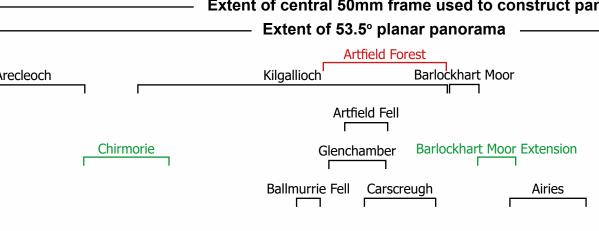


Artfield Forest Wind Farm Environmental Impact Assessment Report

dian de strangen fairfan ann

CALLER AND THE REAL PROPERTY AND		the second s
Baseline Photograph		
	<u> </u>	
North Rhins	Glen App	Arec
	the starts at a b	- 4413 . mai 2514 -
		= 1
		27711
	Sector States I and the	
Wireline Drawing showing Operational and Consented Cumulative Sites - Proposed Artfield	Forest Turbines Shown In Red	
Figure: 5.19a Viewpoint 11: Mull of Galloway	RAMBOLL	Wind Farm Status
Artfield Forest Wind Farm Environmental Impact Assessment Repo		Turbine Colour Key
P ·······························		





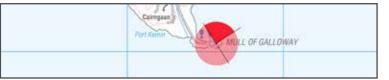
215703 530518 65m AOD 12° 37.96km

Horizontal field of view: Principal distance:

(90° cylindrical projection) Camera: 812.5mm Lens:

Camera height: Date and time:


Nikon D750 50mm (Nikon AF 50mm f/1.4) 1.5m AGL 29/03/2020 16:08



Pur Kame	OS reference: Eye Level: Direction of view:	215703 530518 65m AOD 102°	Horizontal field of view: Principal distance:	(90° cylindrical projection) 812.5mm
Wireline Drawing showing Operational and Consented Cumulative			2 1 -	
Baseline Photograph		Manager and the second	No. of Contraction	
	Realize Ministric			
	Come to State of		Muhaney theory	CREW SCIENCES
the second s				
		-	and the second se	-
the second s				
and the second se				

Distance to Development: 37.96km





Camera: Lens: Camera height: Date and time: Nikon D750 50mm (Nikon AF 50mm f/1.4) 1.5m AGL 29/03/2020 16:08

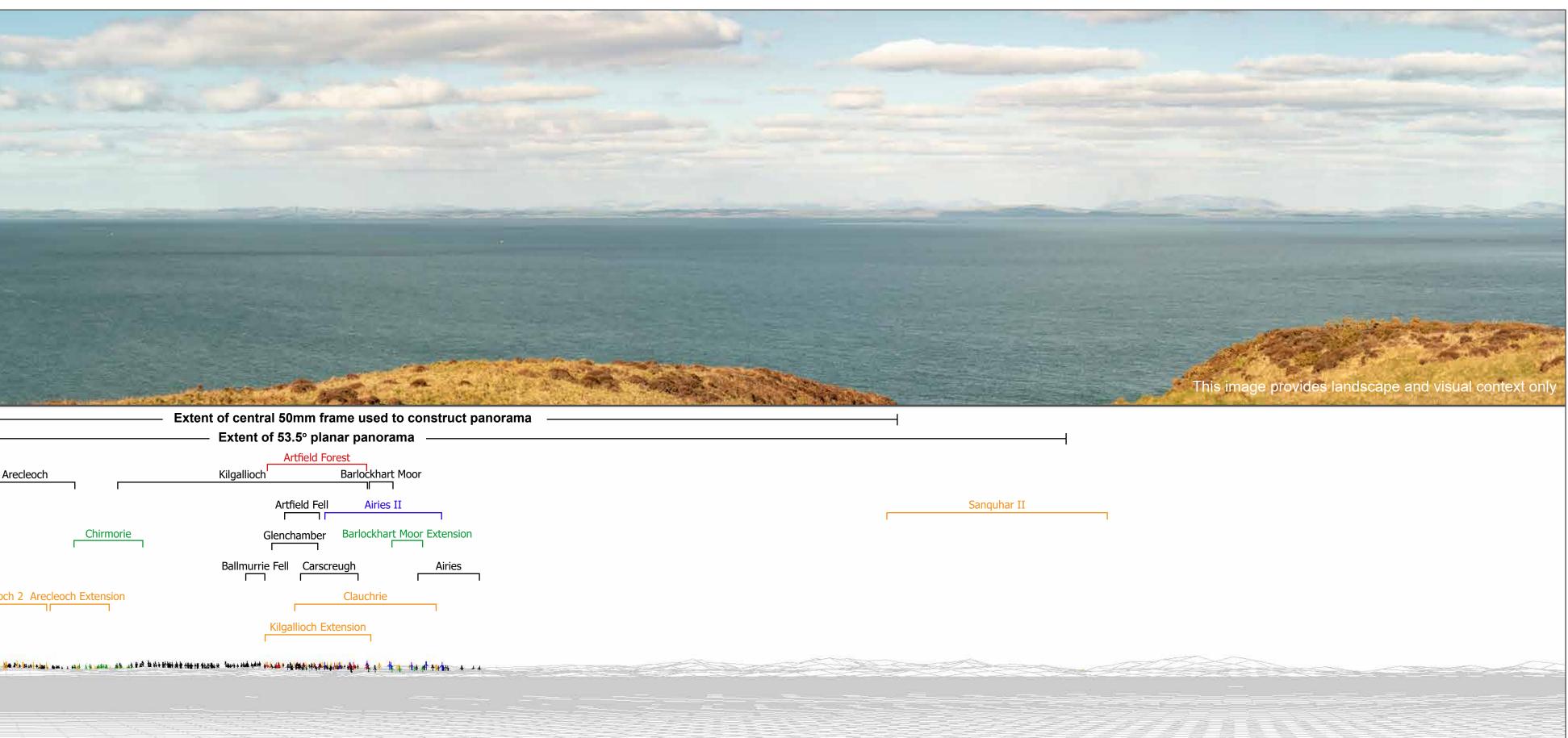


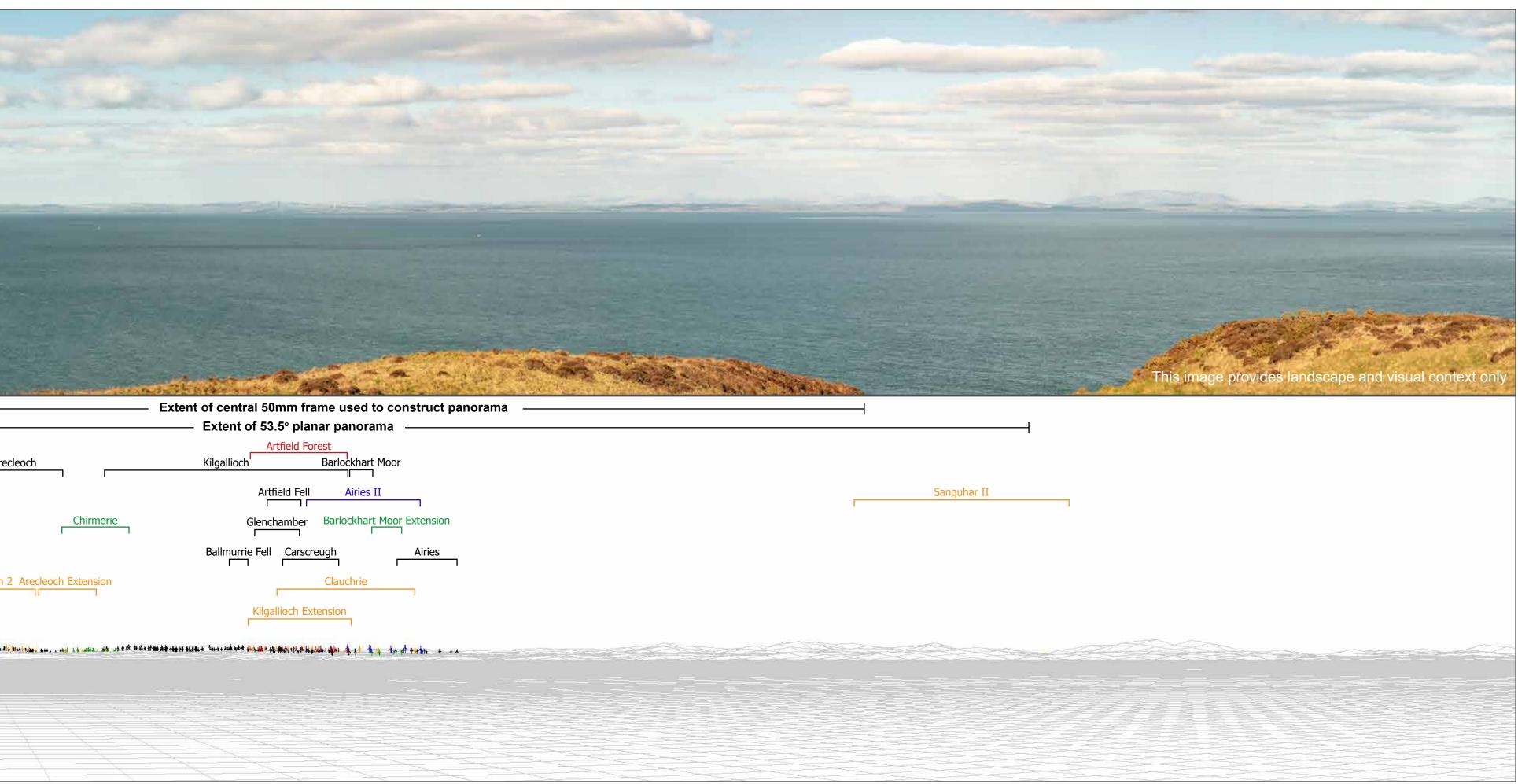
Wind Farm Status Turbine Colour Key



**Figure: 5.19b** Viewpoint 11: Mull of Galloway

A CARLES AND		
Baseline Photograph	A State of the second second second	
North Rhins	Glen App	/ /
		Stranoo
<b>A B 1</b>	في أنها وقد إنها	× + · + + + + + + + + + + + + + + + + +
Wireline Drawing - Proposed Artfield Forest Turbines Shown In Red		
Figure: 5.19c Viewpoint 11: Mull of Galloway	RAMBOLL	Wind Farm State
Artfield Forest Wind Farm Environmental Impact Assessment Report		Turbine Colour k





Scoping In Planning

OS reference: Eye Level: Direction of view: Distance to Development:

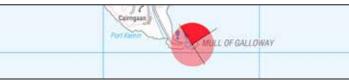
215703 530518 65m AOD 12° 37.96km

Horizontal field of view: Principal distance:

(90° cylindrical projection) Camera: 812.5mm Lens:


Camera height: Date and time:

Nikon D750 50mm (Nikon AF 50mm f/1.4) 1.5m AGL 29/03/2020 16:08



Wireline Drawing	OS reference: Eye Level: Direction of view: Distance to Development:	215703 530518 65m AOD 102° 37.96km	Horizontal field of view: Principal distance:	(90° cylindrical projection) 812.5mm
Easeline Photograph				





Camera: Lens: Camera height: Date and time: Nikon D750 50mm (Nikon AF 50mm f/1.4) 1.5m AGL 29/03/2020 16:08

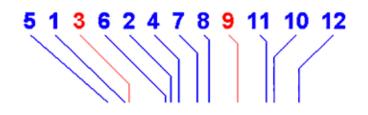


Wind Farm Status Turbine Colour Key



**Figure: 5.19d** Viewpoint 11: Mull of Galloway

						⊦₩ ₩ ₩ ₩	det at
Wireline							
<b>Figure: 5.19e</b> Viewpoint 11: Mull of Gallov			AMBOLL		OS reference: Eye Level: Direction of view:	215703 530518 65m AOD 12°	Horizontal fi Principal dis Paper size:
Artfield Forest Wind Fa	arm Environmental Impact Assessm	nent Report			Distance to Development:	37.96km	Correct prin



Horizontal field of view: Principal distance: Paper size: Correct printed image size: 820 x 260 mm

53.5° (planar projection) 812.5mm 841 x 297 mm

View flat at a comfortable arm's length

- and the state



215703 530518 65m AOD 12° 37.96km

Horizontal field of view: Principal distance: Paper size: Correct printed image size:

53.5° (planar projection) 812.5mm 841 x 297 mm 820 x 260 mm

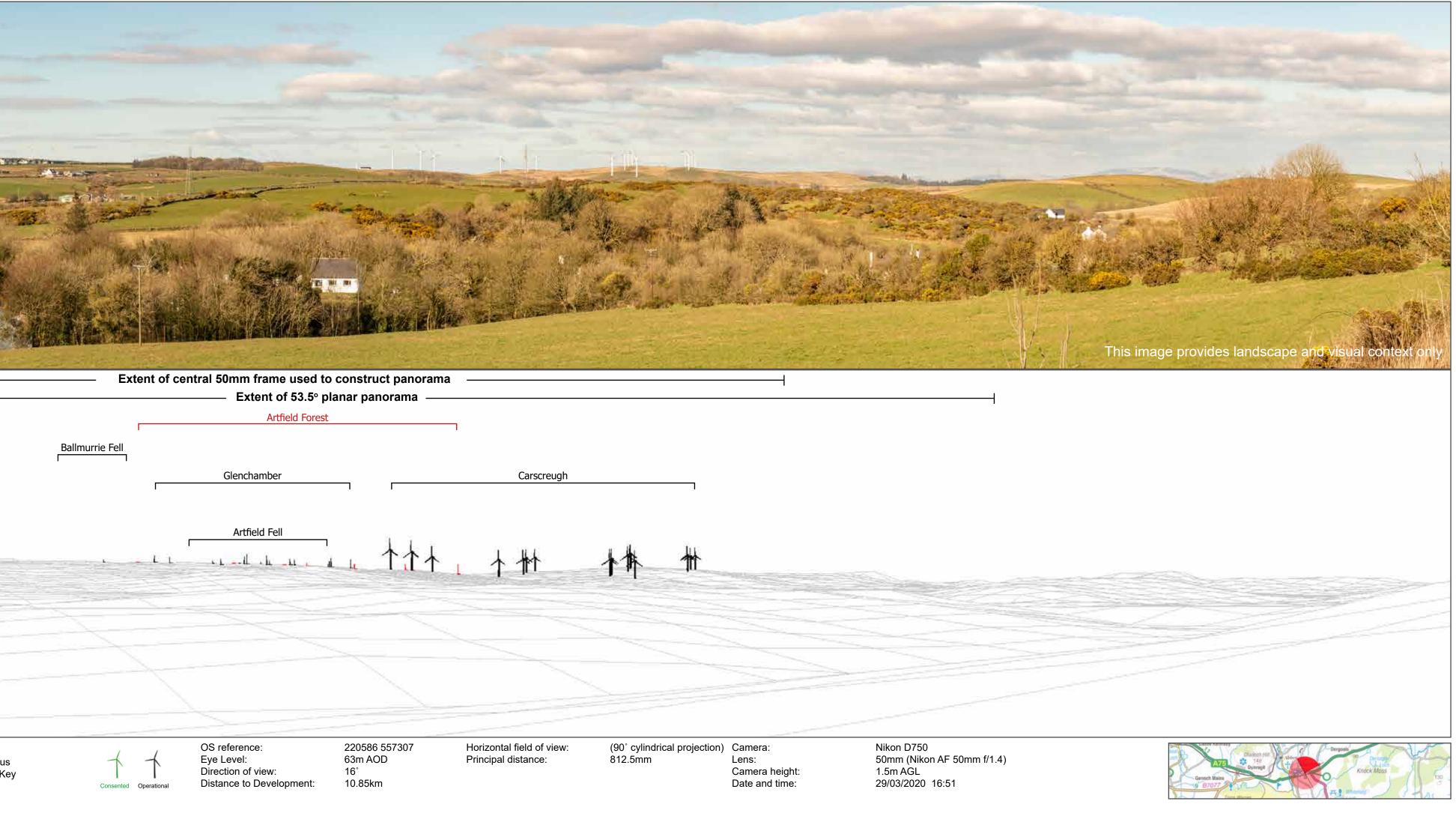
Camera: Lens: Camera height: Date and time:


Nikon D750 50mm (Nikon AF 50mm f/1.4) 1.5m AGL 29/03/2020 16:08





aseline Photograph				F	
Vireline Drawing showing Operational and C	Consented Cumulative Sites -	Proposed Artfield Forest	Turbines Shown In Red	/	
Figure: 5.20a Viewpoint 12: A75, Glenluce Artfield Forest Wind Farm Enviro			RAMB	С́LL	Wind Farm Stat Turbine Colour





Date and time:

29/03/2020 16:51



seline Photograph					
reline Drawing Dranaced Artfield Forest	Turbines Shown In Dad				
reline Drawing - Proposed Artfield Forest igure: <b>5.20c</b> ewpoint 12: A75, Glenluce <b>rtfield Forest Wind Farm Envir</b> d		ssmant Danart	RAMI	BÓLL	Wind Farm Turbine Co



Kev Scoping In Planning Consented OS reference: Eye Level: Direction of view: Distance to Development: 220586 557307 63m AOD 16° 10.85km


Horizontal field of view: Principal distance:

(90° cylindrical projection) Camera: 812.5mm Lens:

Camera height: Date and time:

Nikon D750 50mm (Nikon AF 50mm f/1.4) 1.5m AGL 29/03/2020 16:51





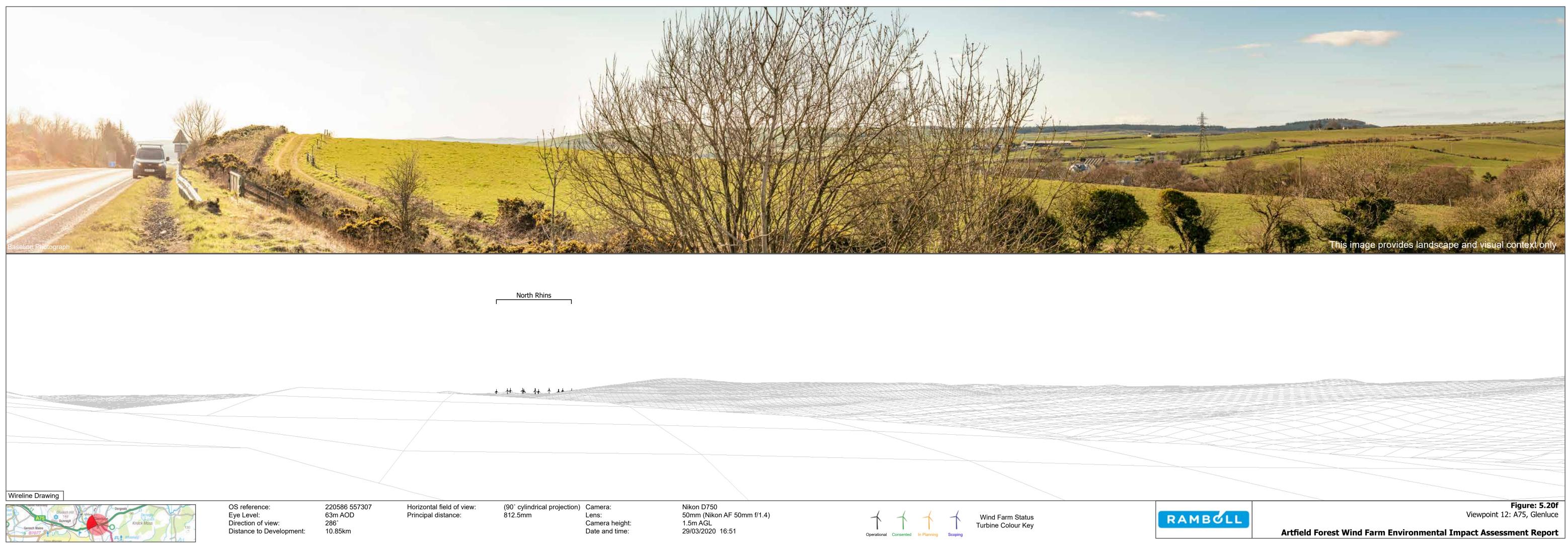
Camera height: Date and time:












<b>Figure: 5.20g</b> Viewpoint 12: A75, Glenluce	
Wireline	



Eye Level: Direction of view: Distance to Development:

220586 557307 63m AOD 16° 10.85km



220586 557307 63m AOD 16° 10.85km

Horizontal field of view: Principal distance: Paper size: Correct printed image size:

53.5° (planar projection)Camera:812.5mmLens:841 x 297 mmCamera he820 x 260 mmDate and f


Camera height: Date and time:

Nikon D750 50mm (Nikon AF 50mm f/1.4) 1.5m AGL 29/03/2020 16:51



**Figure: 5.20h** Viewpoint 12: A75, Glenluce







Direction of view: Distance to Development: 7.77km

Camera height: Date and time:

30/03/2020 06:49



Wind Farm Status Turbine Colour Key





221349 560323 130m AOD 106° 7.77km

Horizontal field of view: Principal distance:

(90° cylindrical projection) Camera: 812.5mm Lens:

Camera height: Date and time:

Nikon D750 50mm (Nikon AF 50mm f/1.4) 1.5m AGL 30/03/2020 06:49



Wind Farm Status Turbine Colour Key

**Figure: 5.21d** Viewpoint 13: Whitecairn Caravan Site

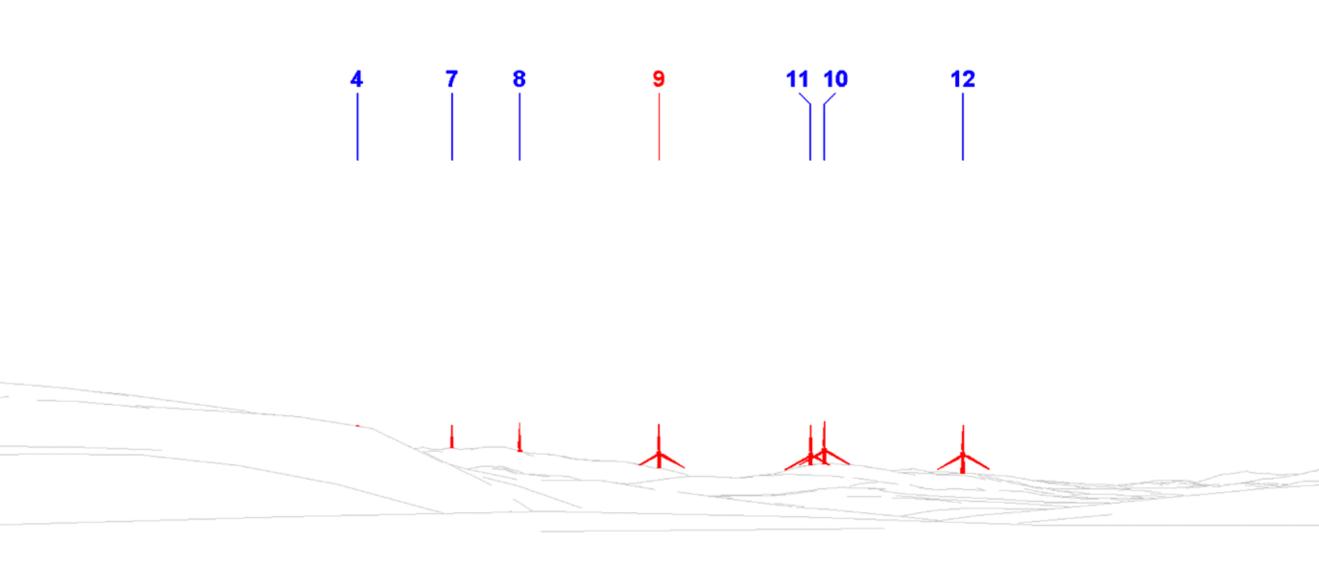


Wireline

**Figure: 5.21e** Viewpoint 13: Whitecairn Caravan Site



Artfield Forest Wind Farm Environmental Impact Assessment Report



OS reference: Eye Level: Direction of view: Distance to Development: 7.77km

221349 560323 130m AOD 16°

Horizontal field of view: Principal distance: Paper size: Correct printed image size: 820 x 260 mm

53.5° (planar projection) 812.5mm 841 x 297 mm

View flat at a comfortable arm's length



221349 560323 130m AOD 16° 7.77km

Horizontal field of view:53.5° (planar projection)Principal distance:812.5mmPaper size:841 x 297 mmCorrect printed image size:820 x 260 mm

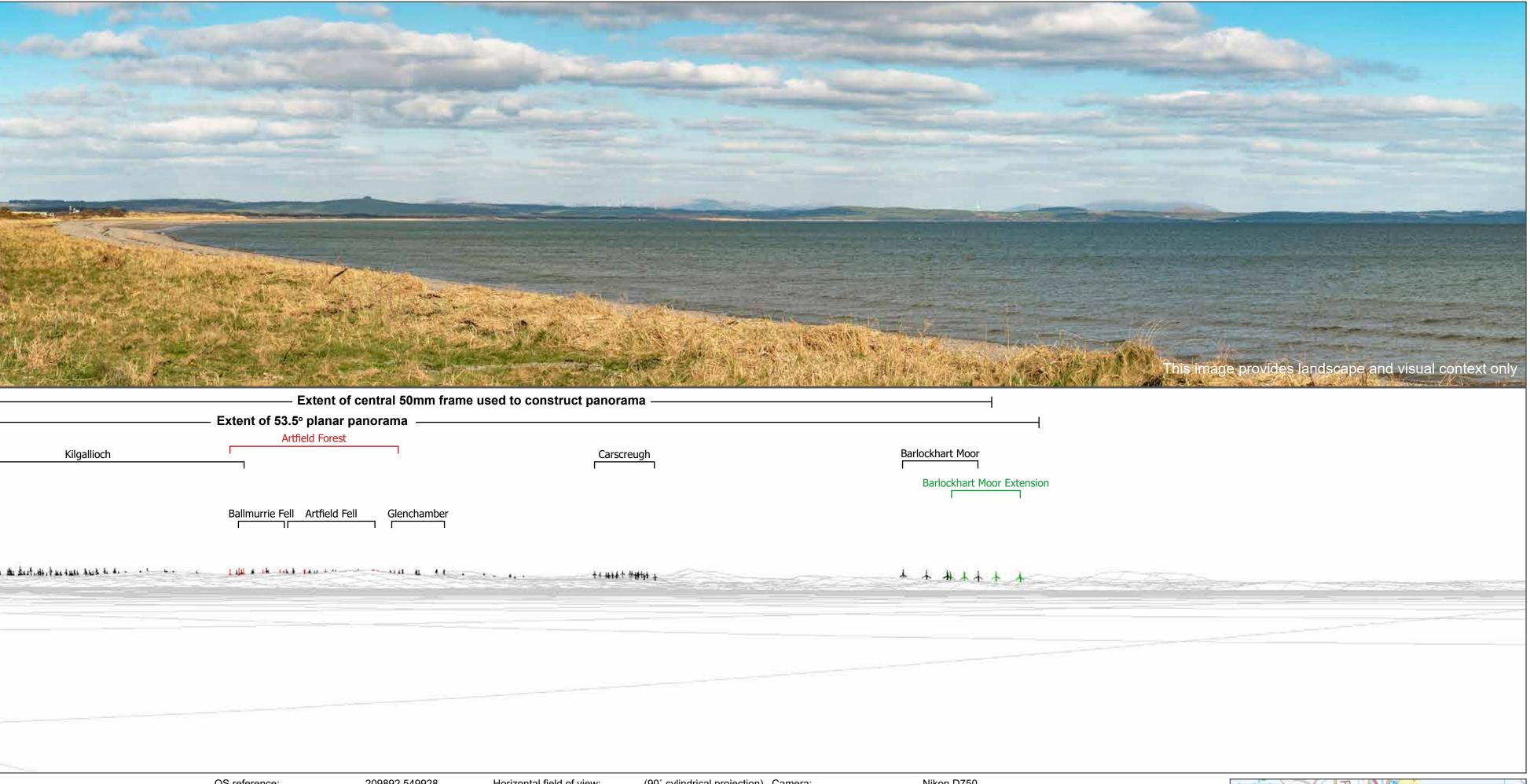
Camera: Lens: Camera height: Date and time: Nikon D750 50mm (Nikon AF 50mm f/1.4) 1.5m AGL 30/03/2020 06:49



**Figure: 5.21f** Viewpoint 13: Whitecairn Caravan Site



		-
		A State of the second s
	No.	
Paceline Distograph		
Baseline Photograph		
		Chirmorie
Glen App	Arecleoch	
At the states		ar 1 Mar 4 ar
Wireline Drawing showing Operational and Consented Cumulative Sites - Proposed Artfield Forest Tu	Irbines Shown In Red	
Figure: 5.22a   Viewpoint 14: Sandhead   Artfield Forest Wind Farm Environmental Impact Assessment Report	RAMBOLL	Wind Farm Statu Turbine Colour K







209892 549928 2m AOD 37° 22.39km

Horizontal field of view: Principal distance:

(90° cylindrical projection) Camera: 812.5mm Lens:

Camera height: Date and time:

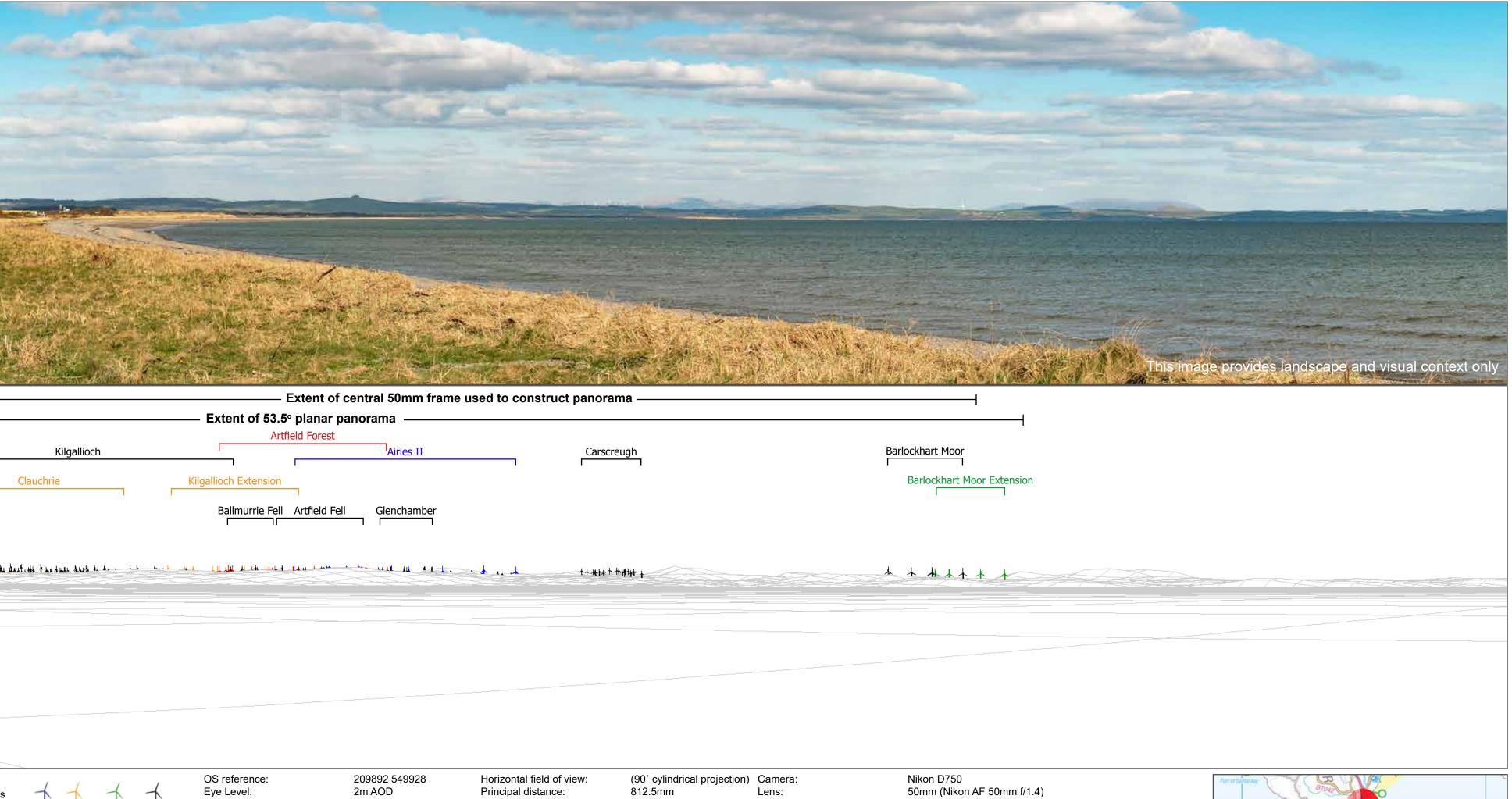
Nikon D750 50mm (Nikon AF 50mm f/1.4) 1.5m AGL 29/03/2020 15:31







		the second second		
Baseline Photograph		N Participant I		
	Stranoch 2 Chir	morie		
Glen App	Arecleoch	Γ		
Alt i k i k i i		иц , #4 4.4 4.4 4.4 4.4 4.4 4.4 4.4 4.4 4.4		
Wireline Drawing - Proposed Artfield Forest Turbines Shown In Red				
Figure: 5.22c   Viewpoint 14: Sandhead   Artfield Forest Wind Farm Environmental Impact Assessment Report	RAMBOLL	Wind Farm Statu Turbine Colour k		



i the destribuly here to a set the set of th



Eye Level: Direction of view: Distance to Development:

2m AOD 37° 22.39km

Camera height: Date and time:

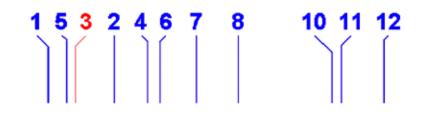
Nikon D750 50mm (Nikon AF 50mm f/1.4) 1.5m AGL 29/03/2020 15:31





				and the second sec
		*		
Nireline				
Sauro 5 220				
igure. J.zze				
liewpoint 14: Sandhead		6	man a second for a	
Figure: 5.22e /iewpoint 14: Sandhead			RAMBOLL	

Artfield Forest Wind Farm Environmental Impact Assessment Report





53.5° (planar projection) 812.5mm 841 x 297 mm OS reference: 209892 549928 Horizontal field of view: 2m AOD 37° Principal distance: Eye Level: Direction of view: Paper size: Correct printed image size: 820 x 260 mm Distance to Development: 22.39km

View flat at a comfortable arm's length



209892 549928 2m AOD 37° 22.39km

Horizontal field of view:53.5° (planar projection)Principal distance:812.5mmPaper size:841 x 297 mmCorrect printed image size:820 x 260 mm

Camera: Lens: Camera height: Date and time: Nikon D750 50mm (Nikon AF 50mm f/1.4) 1.5m AGL 29/03/2020 15:31



Figure: 5.22f Viewpoint 14: Sandhead

Kilgallioch	
· · · · · · · · · · · · · · · · · · ·	the the t
Wireline Drawing showing Operational and Consented Cumulative Sites - Proposed Artfield Forest Turbines Shown In Red	
Figure: 5.23a Viewpoint 15: Mains of Larg, New Luce   Artfield Forest Wind Farm Environmental Impact Assessment Report RAMBOLL	Wind Farm Turbine Col





Date and time:

29/03/2020 13:54



								Charles and
Kilgallioch	K	Extent	of central 50mm frame used Extent of 53.5° planar Artfield Forest		ma Airies II Artfield Fell			
Wireline Drawing - Proposed Artfield Forest Turbines Shown In Red   Figure: 5.23c   Viewpoint 15: Mains of Larg, New Luce   Artfield Forest Wind Farm Environmental Impact Assessment Report	Wind Farm Status Turbine Colour Key	$\begin{array}{c} \\ \\ \\ \\ \\ \\ \\ \\ \\ \\ \\ \\ \\ \\ \\ \\ \\ \\ \\$	Eye Level: Direction of view:	216949 564936 67m AOD 58° 7.03km	Horizontal field of view: Principal distance:	(90° cylindrical projection) 812.5mm	) Camera: Nik Lens: 50r Camera height: 1.5 Date and time: 29/	likor 0mn .5m 9/03



