

#### **Predicted Views**

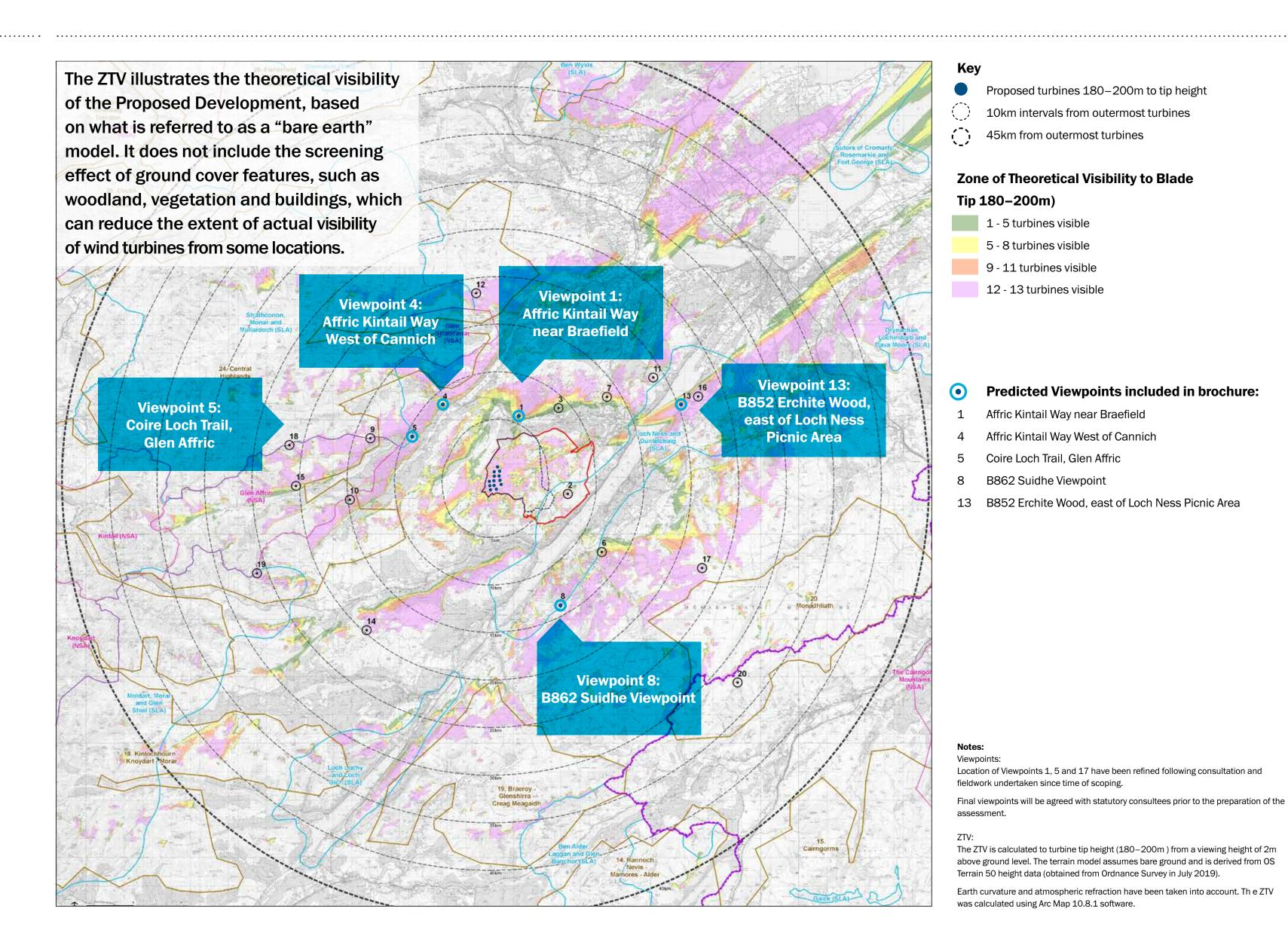
#### **Zone of Theoretical Visibility (ZTV)**



We have agreed a range of viewpoints with The Highland Council and NatureScot to ensure the most suitable locations are selected to illustrate the visibility of the wind farm. These have helped to inform our decisions on siting turbines.

Five visualisations have been provided to demonstrate how the proposed wind farm would look at its proposed size of 13 turbines at 180–200m to blade tip.

All illustrations have been created to comply with NatureScot guidance on the visual representation of wind farms. Illustrations for all locations will be submitted as part of our application and will be available to view.



# Viewpoint 1: Affric Kintail Way near Braefield



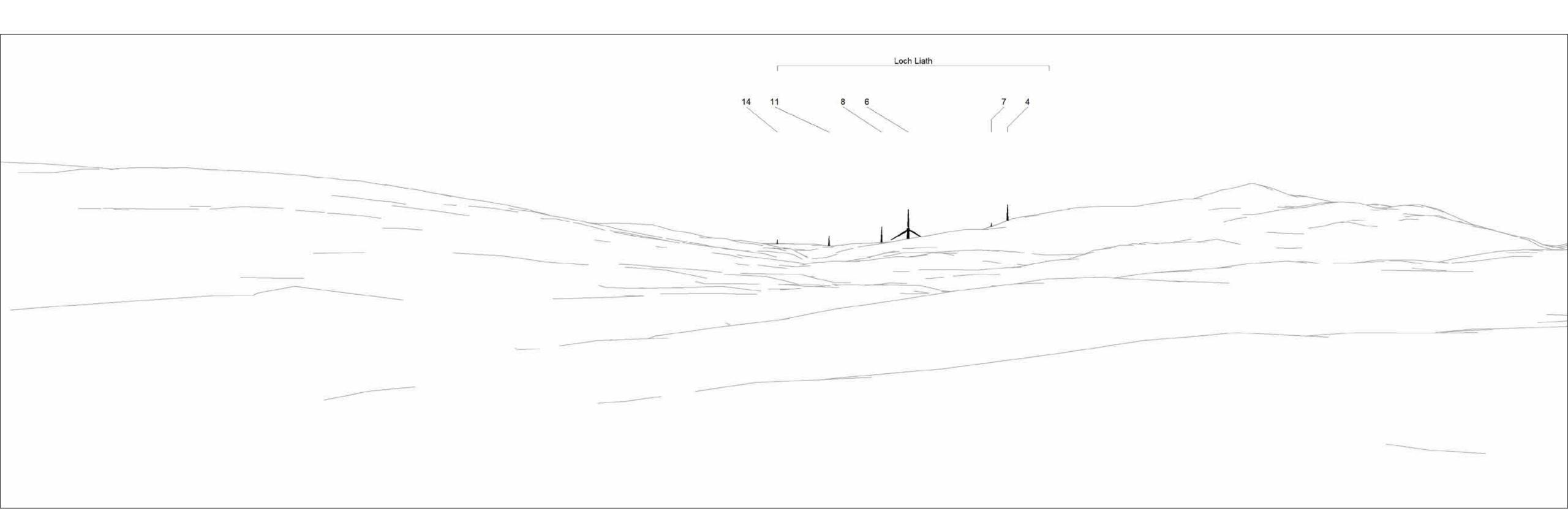
**CURRENT VIEW** 



#### Viewpoint 1: Affric Kintail Way near Braefield



**WIREFRAME** 



### Viewpoint 1: Affric Kintail Way near Braefield



PREDICTED VIEW



## Viewpoint 4: Affric Kintail Way West of Cannich



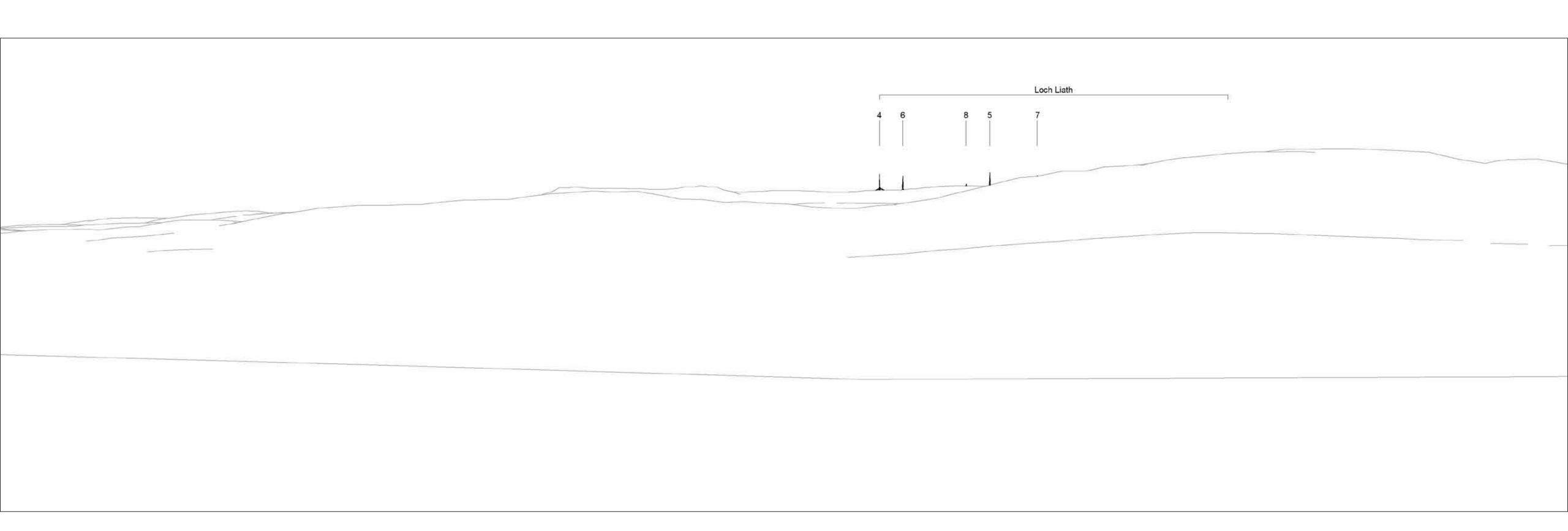
**CURRENT VIEW** 



#### Viewpoint 4: Affric Kintail Way West of Cannich



**WIREFRAME** 



## Viewpoint 4: Affric Kintail Way West of Cannich



PREDICTED VIEW



# Viewpoint 5: Coire Loch Trail, Glen Affric



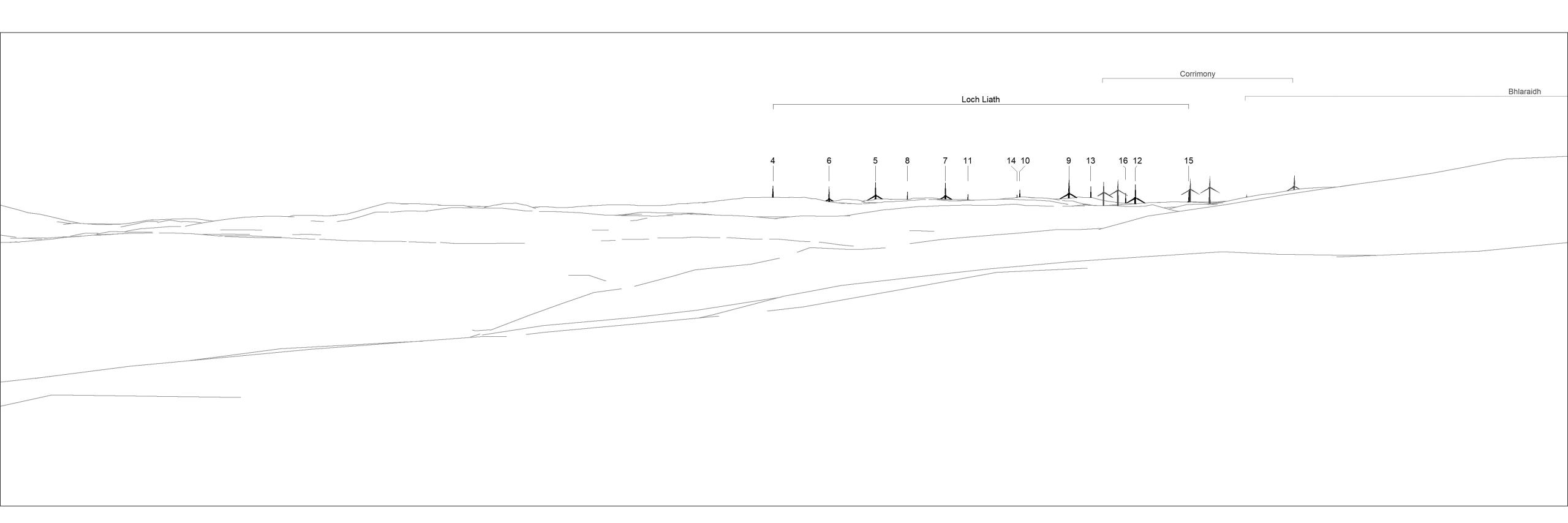
**CURRENT VIEW** 



#### Viewpoint 5: Coire Loch Trail, Glen Affric



**WIREFRAME** 



## Viewpoint 5: Coire Loch Trail, Glen Affric



PREDICTED VIEW



# Viewpoint 8: B862 Suidhe Viewpoint



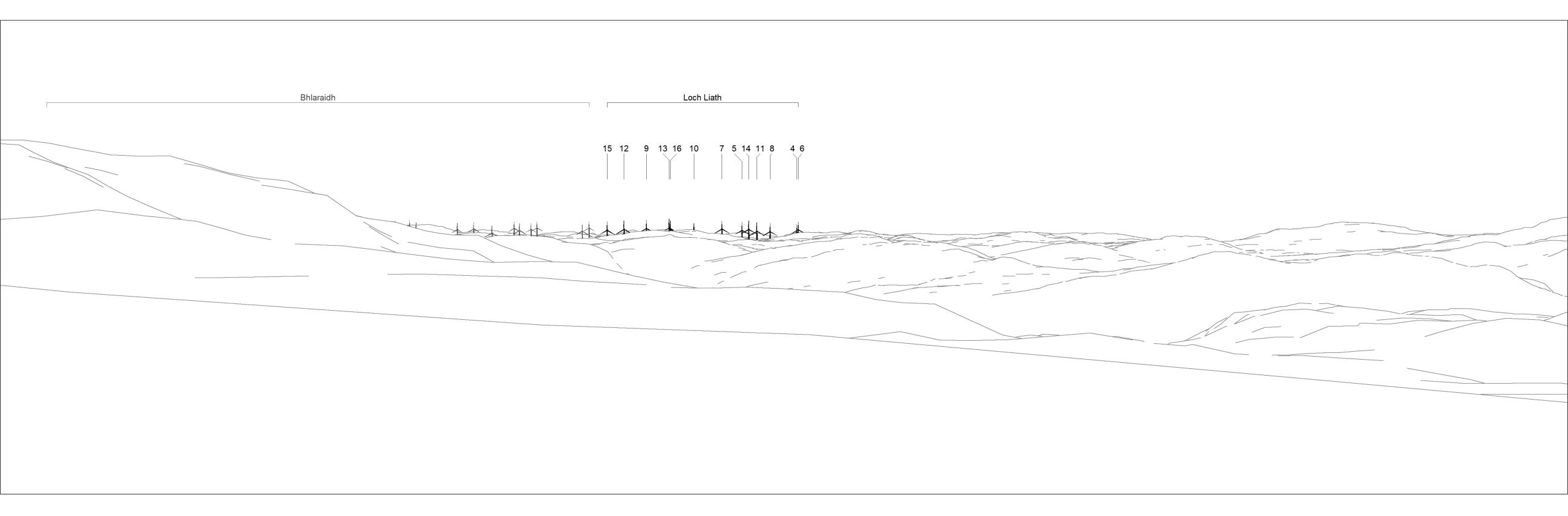
**CURRENT VIEW** 



#### Viewpoint 8: B862 Suidhe Viewpoint



**WIREFRAME** 



# Viewpoint 8: B862 Suidhe Viewpoint



PREDICTED VIEW



# Viewpoint 13: B852 Erchite Wood, east of Loch Ness Picnic Area



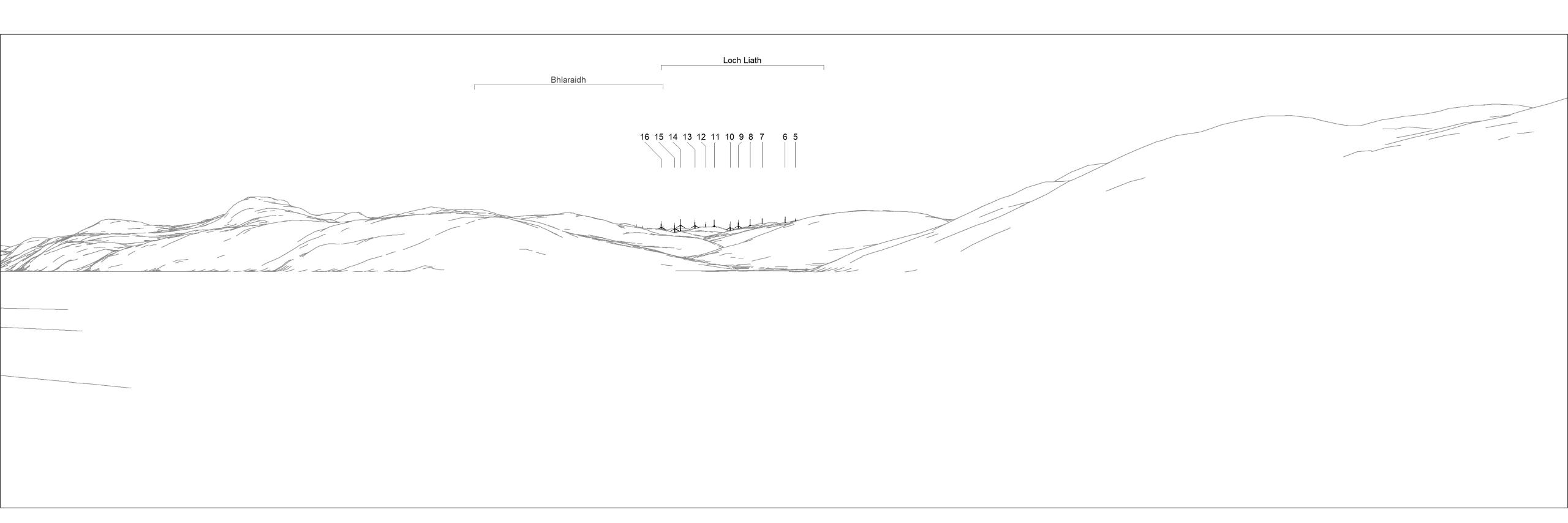
**CURRENT VIEW** 



# Viewpoint 13: B852 Erchite Wood, east of Loch Ness Picnic Area



**WIREFRAME** 



# Viewpoint 13: B852 Erchite Wood, east of Loch Ness Picnic Area



PREDICTED VIEW

