

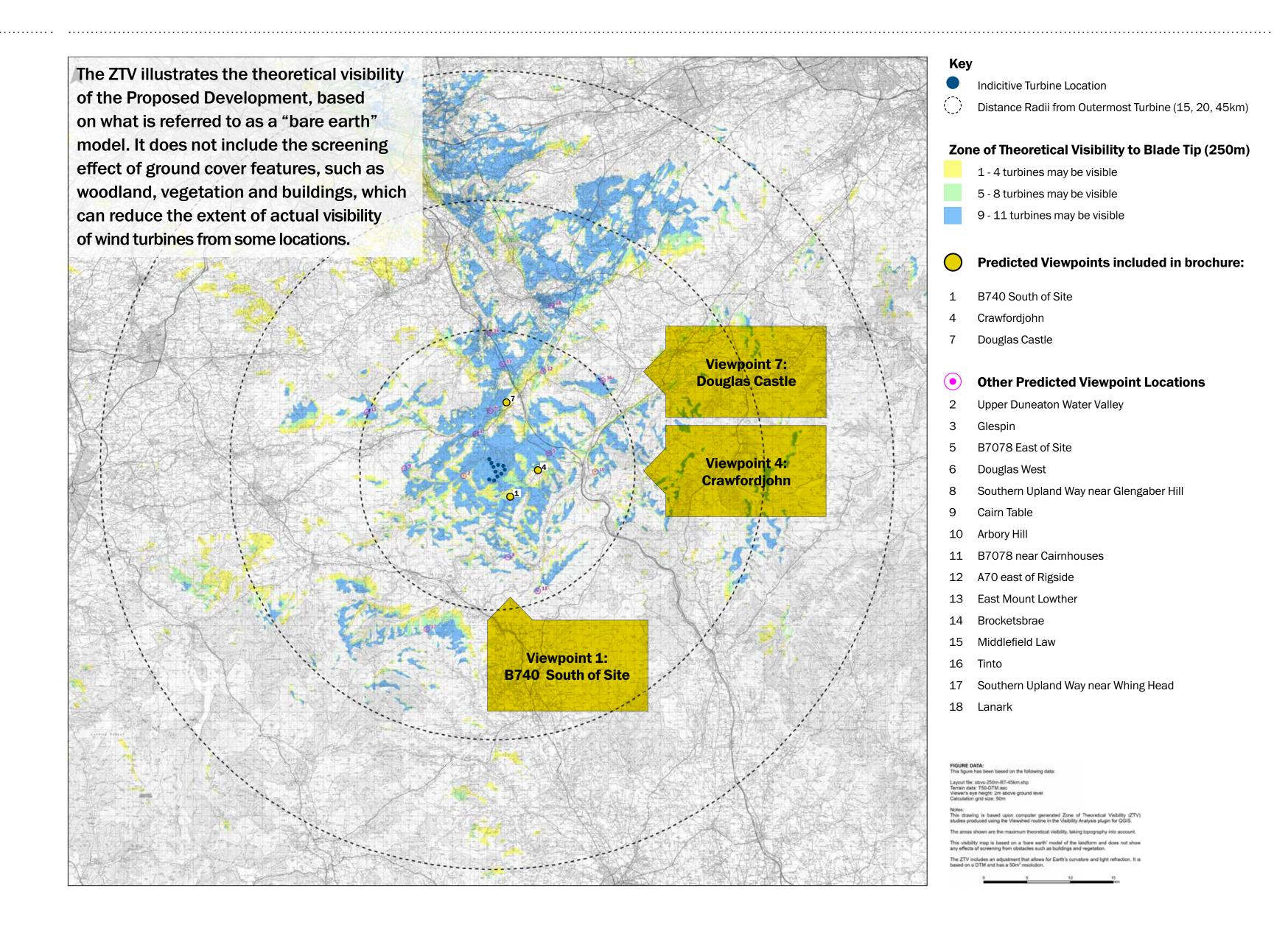
#### **Predicted Views**

#### **Zone of Theoretical Visibility (ZTV)**



We are currently in the process of agreeing locations of viewpoints with South Lanarkshire Council and NatureScot to ensure the most suitable locations are selected to illustrate the effects of the wind farm. The locations of these will be available to view at our second exhibition, before an application is submitted.

Three visualisations have been provided to demonstrate how the proposed wind farm would look at its maximum size of 11 turbines at 250m to blade tip. We will refine the project according to results of ongoing surveys and community feedback.



## Viewpoint 1: B740 South of Site



PREDICTED VIEW



# Viewpoint 1: B740 South of Site



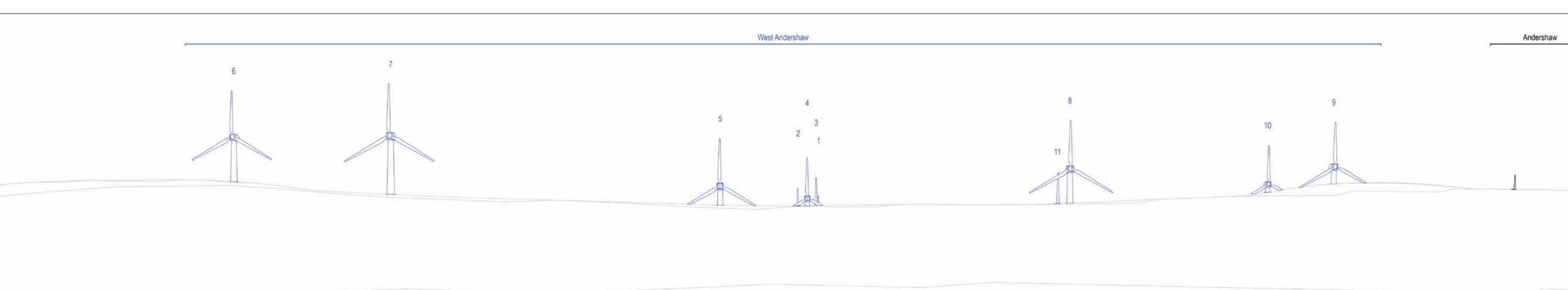
PREDICTED VIEW (WITH TURBINE LOCATION MARKERS)



## Viewpoint 1: B740 South of Site



**WIREFRAME** 



## Viewpoint 4: Crawfordjohn




PREDICTED VIEW



## Viewpoint 4: Crawfordjohn




PREDICTED VIEW (WITH TURBINE LOCATION MARKERS)



## Viewpoint 4: Crawfordjohn



**WIREFRAME** 



## **Viewpoint 7: Douglas Castle**



PREDICTED VIEW



## **Viewpoint 7: Douglas Castle**



PREDICTED VIEW (WITH TURBINE LOCATION MARKERS)



## **Viewpoint 7: Douglas Castle**



**WIREFRAME** 

